#### OC LOOPS

Gap Closure Feasibility Study

Virtual Workshop February 16, 2023





#### Virtual Meeting Guidelines

#### Welcome

- Meeting Ground Rules
  - All perspectives are welcome
  - Submit Questions
  - Be respectful of other opinions
- This meeting is being recorded

#### Questions

- To ask a question:
  - Click on the Q&A Icon
  - Type into the text box



#### Agenda

- Welcome & Introductions
- Project Partners & Background
- Defining the OC Loops
- Desired Riders
- Review Concepts
- Next Steps



#### **Project Partnerships**







Project Managed by OCTA



Project Consultant Team

Project Development Team through Partnership with Representatives from Local Cities, County of Orange, Rancho Mission Viejo, and Transportation Corridor Agencies

#### **OC Loops**

Regional Planning by OCTA in OC Active Identified 3 New Branded Regional Bikeways

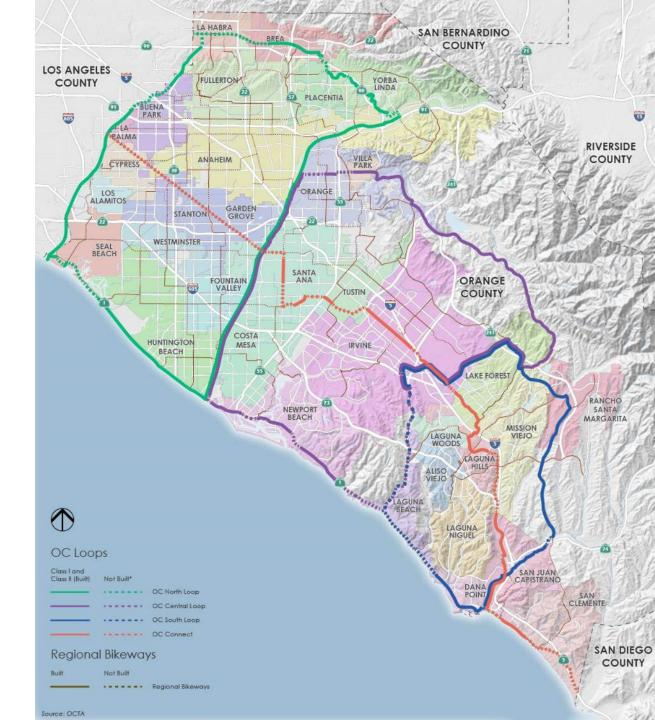
OC North Loop

New: OC Central Loop

• New: OC South Loop

• New: OC Connect



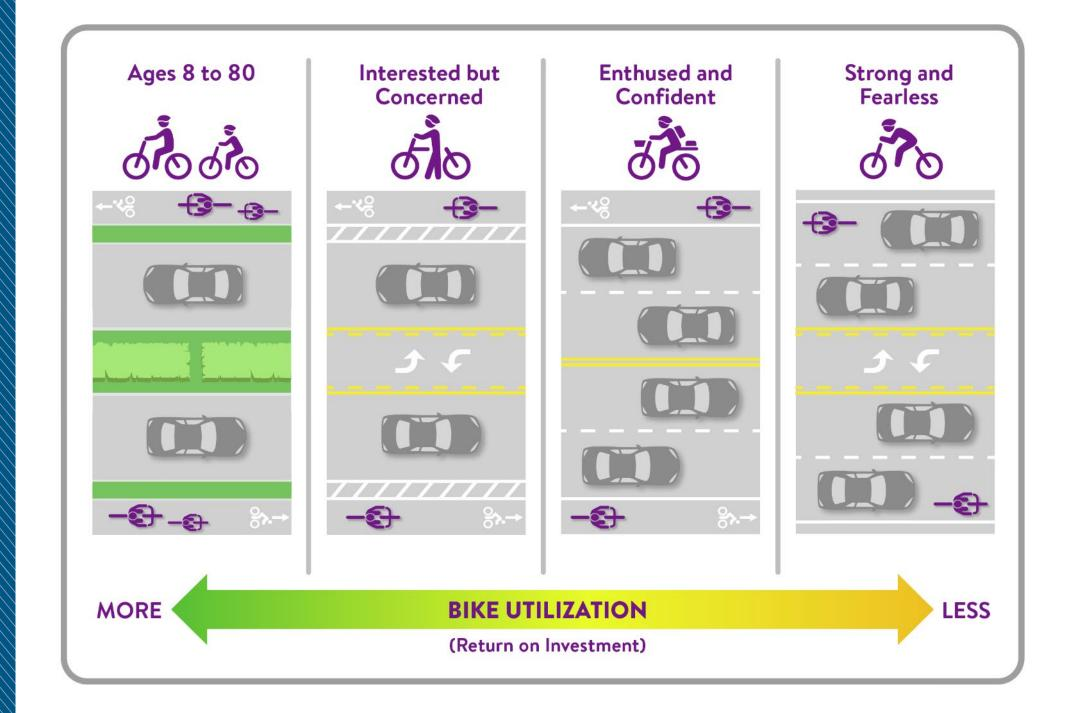


#### **Bikeway Network & Desired Riders**

OC Loops to serve an 8 to 80 (year old) audience









## Instructions

Go to

www.menti.com

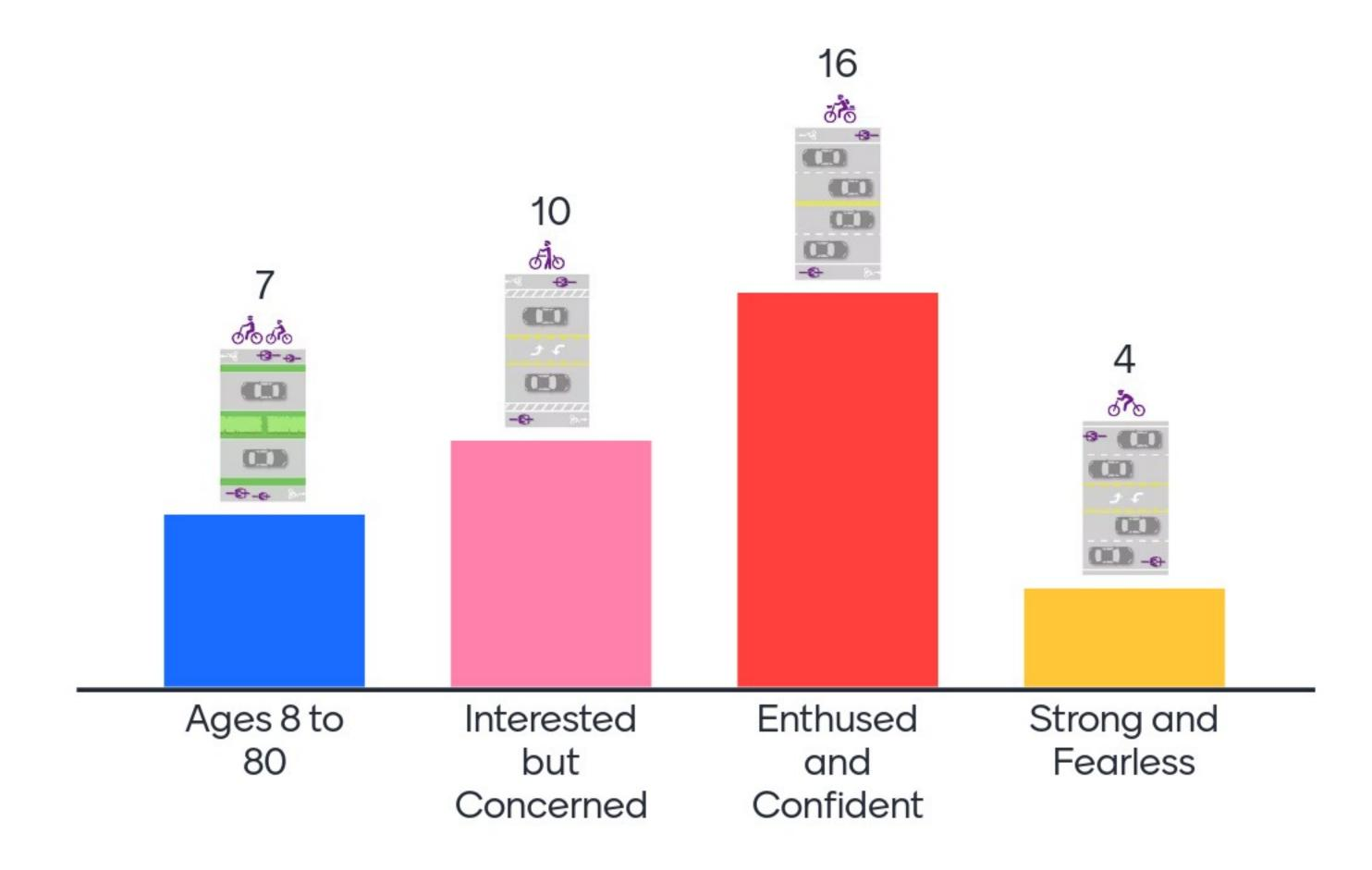
Enter the code



Or use QR code

#### **Mentimeter**

## Which Type of Rider are You?





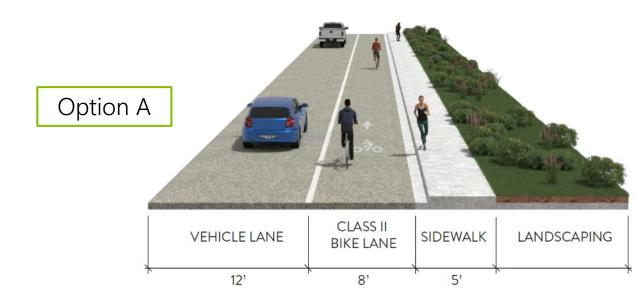
## **Examples of Bikeway Infrastructure**

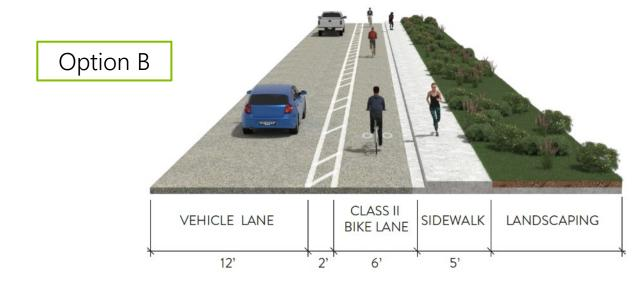
#### A. Class II Bike Lane:

- Accommodates "Strong and Fearless" cyclists
- No barrier separation for bicyclists

#### **B. Buffered Bike Lane:**

- Accommodates "Strong and Fearless" cyclists
- No barrier separation for bicyclists

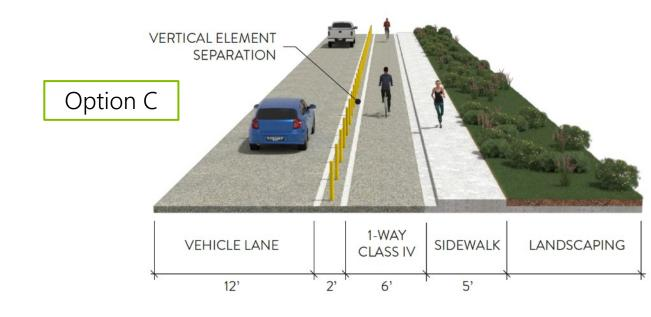




## **Examples of Bikeway Infrastructure**

#### C. Class IV Cycle Track:

- Accommodates "Interested but Concerned" cyclists
- Vertical element raises visibility of bicycle lane
- Multiple options for separation




#### **VERTICAL ELEMENT OPTIONS**

**DELINEATORS** 



CONCRETE BARRIER







## **Examples of Bikeway Infrastructure**

#### D. Class I Shared Use Path:

- Accommodates "Enthused and Confident" & "Interested but Concerned" cyclists
- May require Property Acquisition

# Option D VEHICLE LANE CLASS II BIKE LANE 2-WAY CLASS I 12' 5' 2' 12'

#### E. Lane Reduction + Class I Path

- Accommodates "Enthused and Confident" & "Interested but Concerned" cyclists
- May affect traffic operations by removing one travel lane




## Public Engagement Activities

**Outreach Events** 

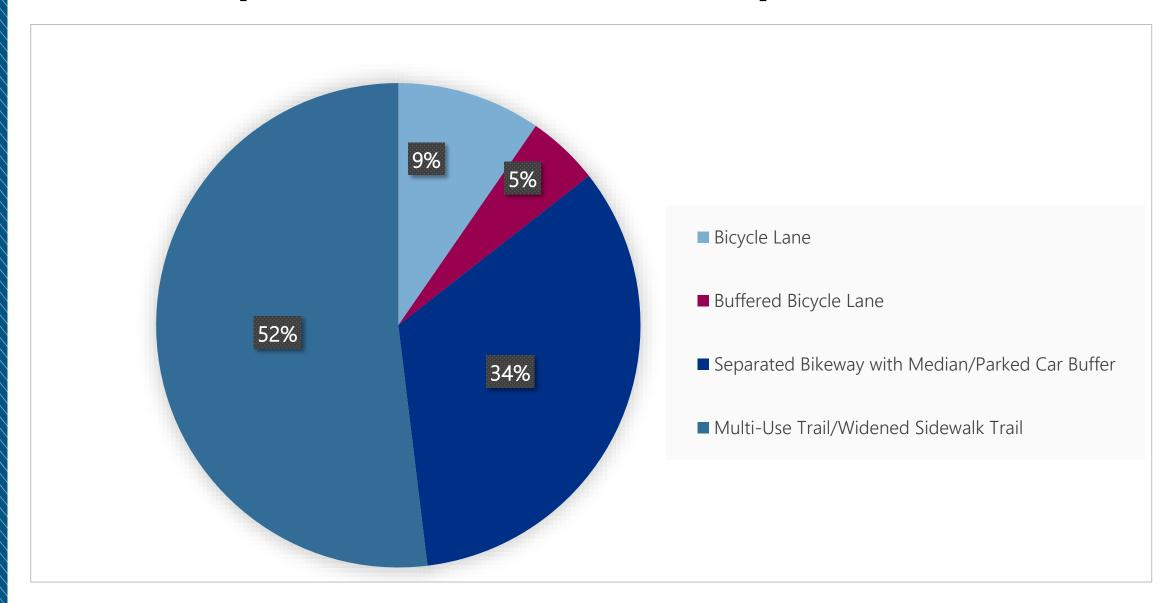
- Tabling at 10 events/trails in South County
- Virtual Workshop in March 2022
- Focus Meetings with Agency Staff



#### Public Input on Desired Bikeways



#### **Public Input on Desired Bikeways**



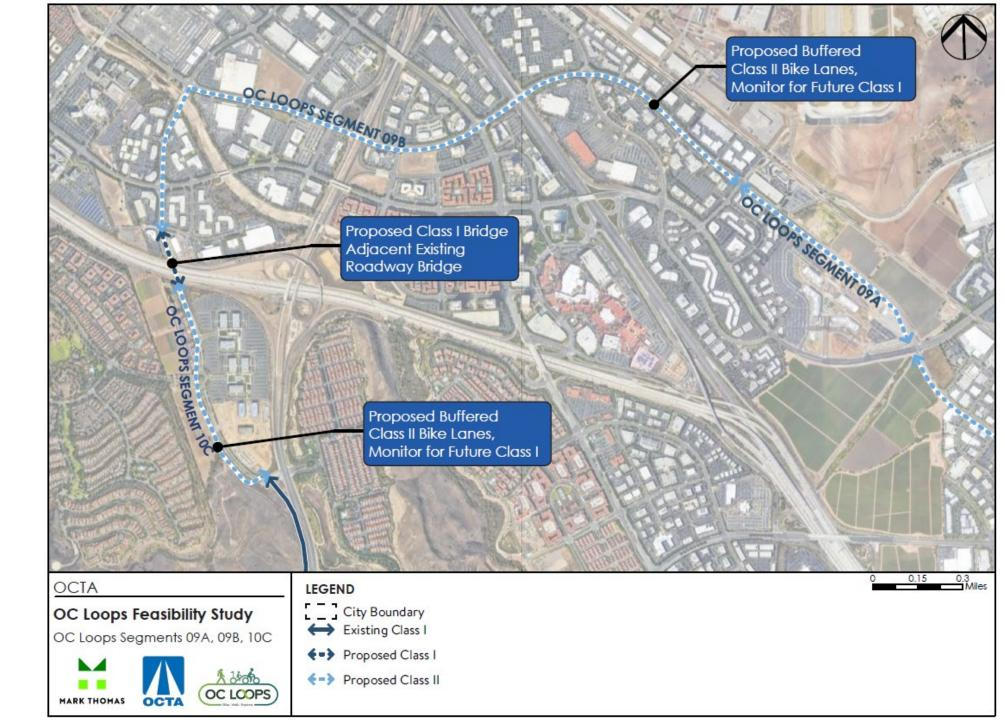
#### Mentimeter

## Which bikeway type do you feel comfortable on?





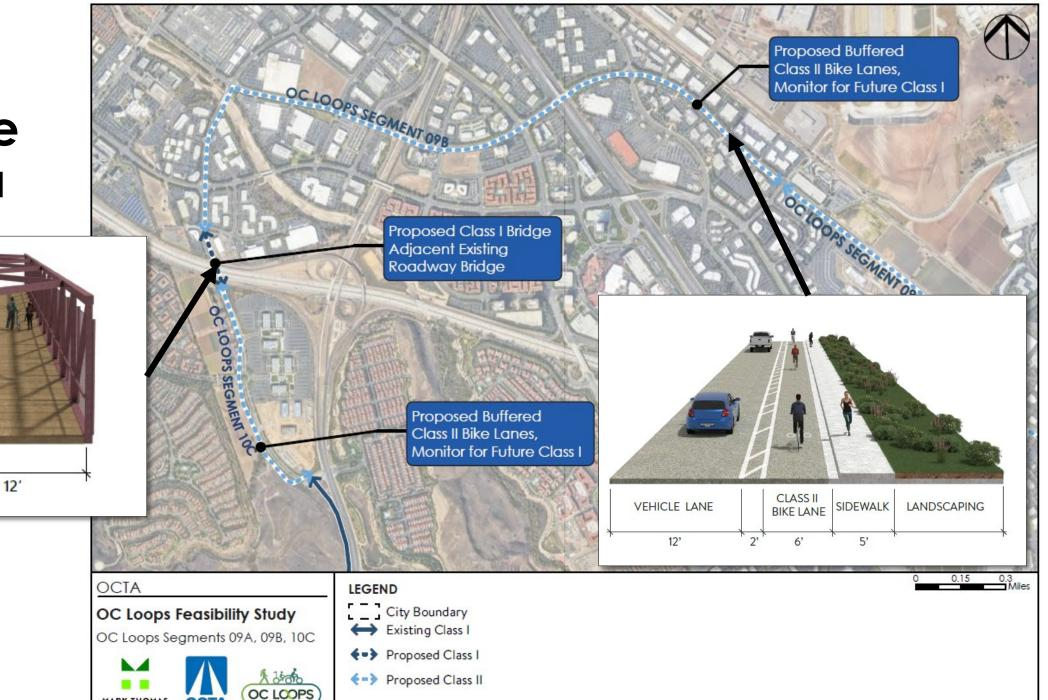
#### Irvine Area



#### Irvine Area

MARK THOMAS

OCTA





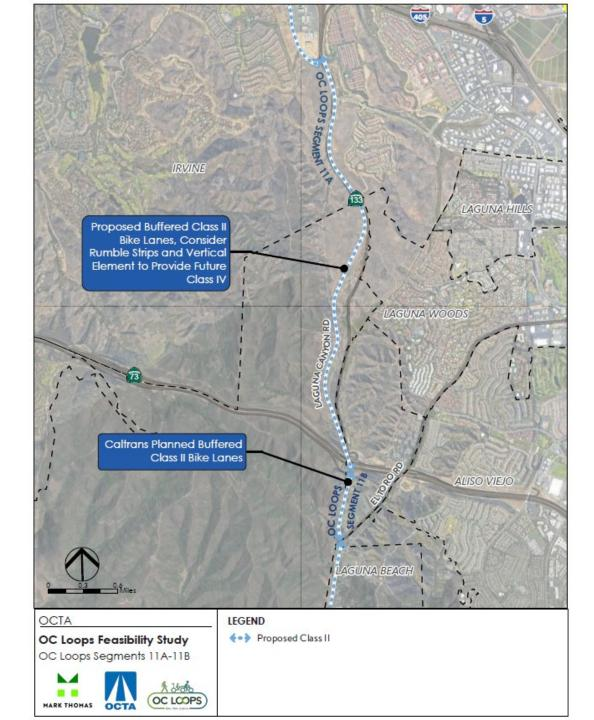
## What is one word you would use to describe the bridge over the 405?

**Mentimeter** 

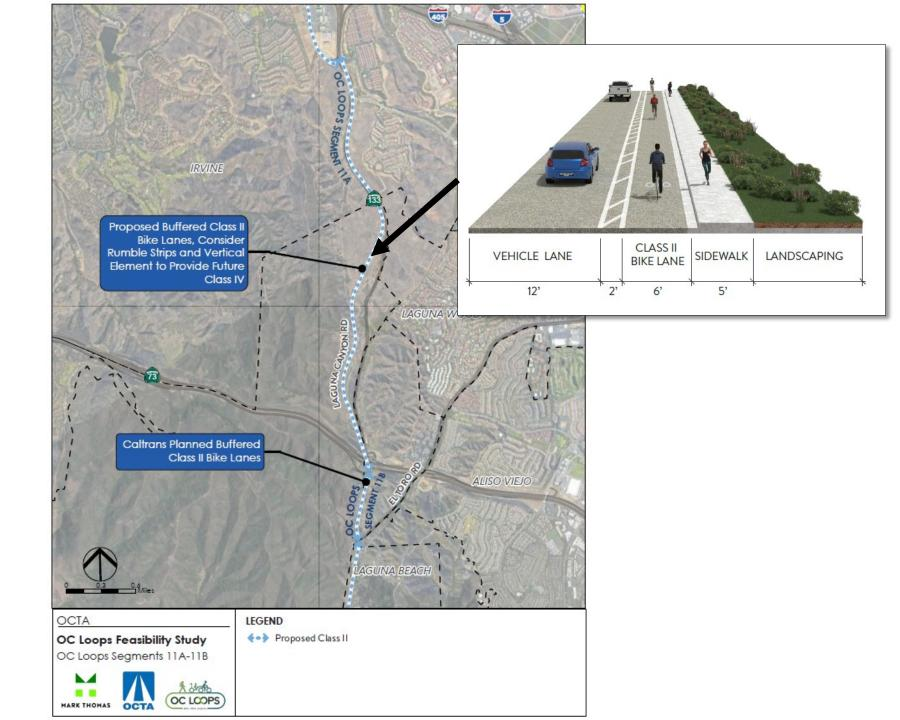




#### Irvine to Laguna Beach Area



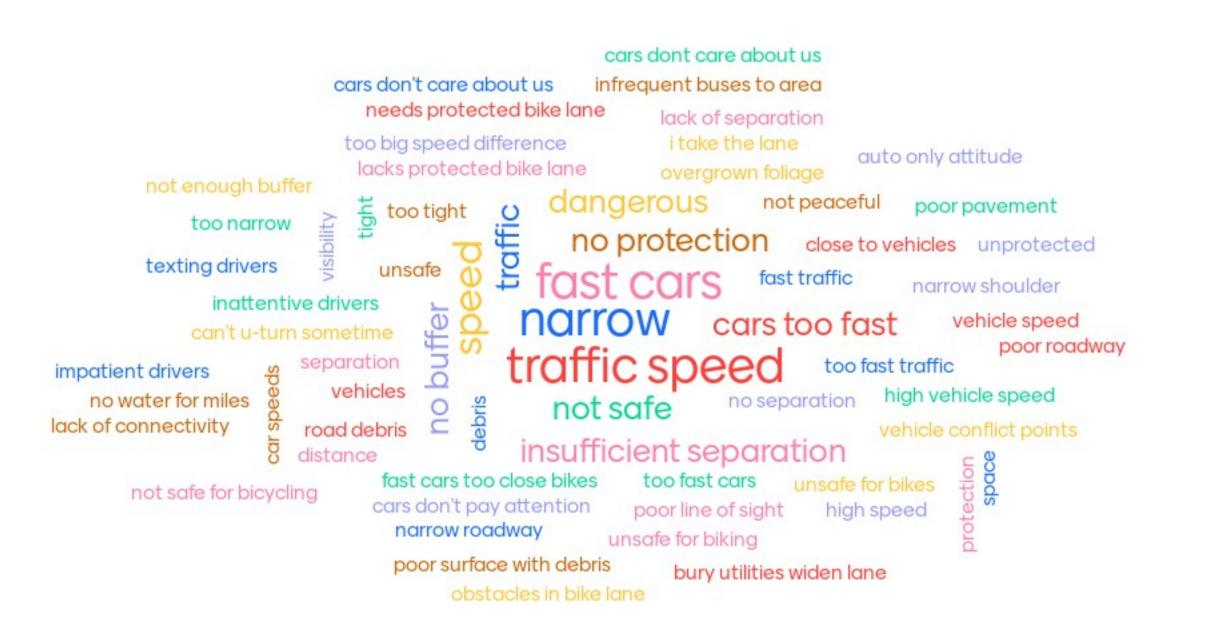
## Irvine to Laguna Beach Area





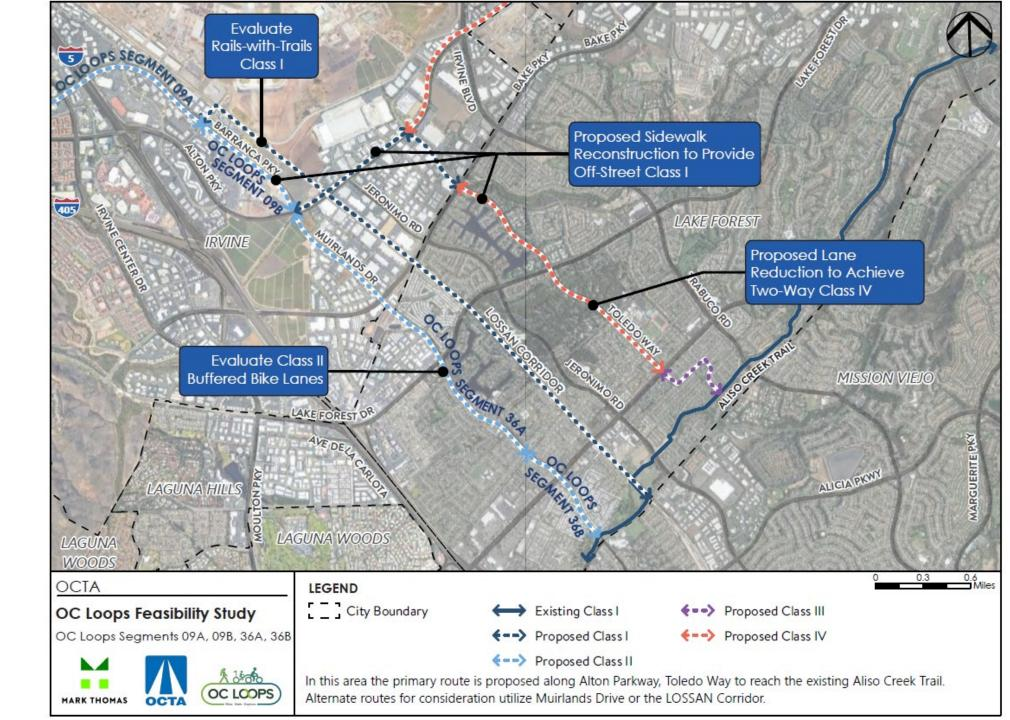
Please name 1-3 reasons that prevent you from bicycling on Laguna Canyon Road (i.e., hills, distance, vehicles, etc.)

**Mentimeter** 

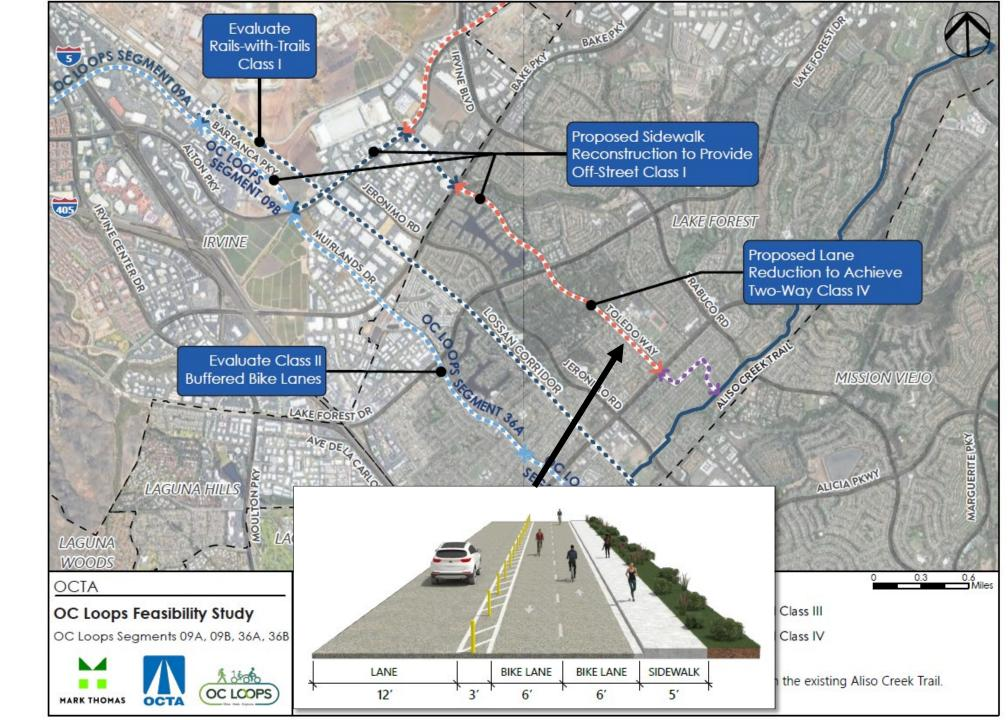




#### Lake Forest Area



#### Lake Forest Area



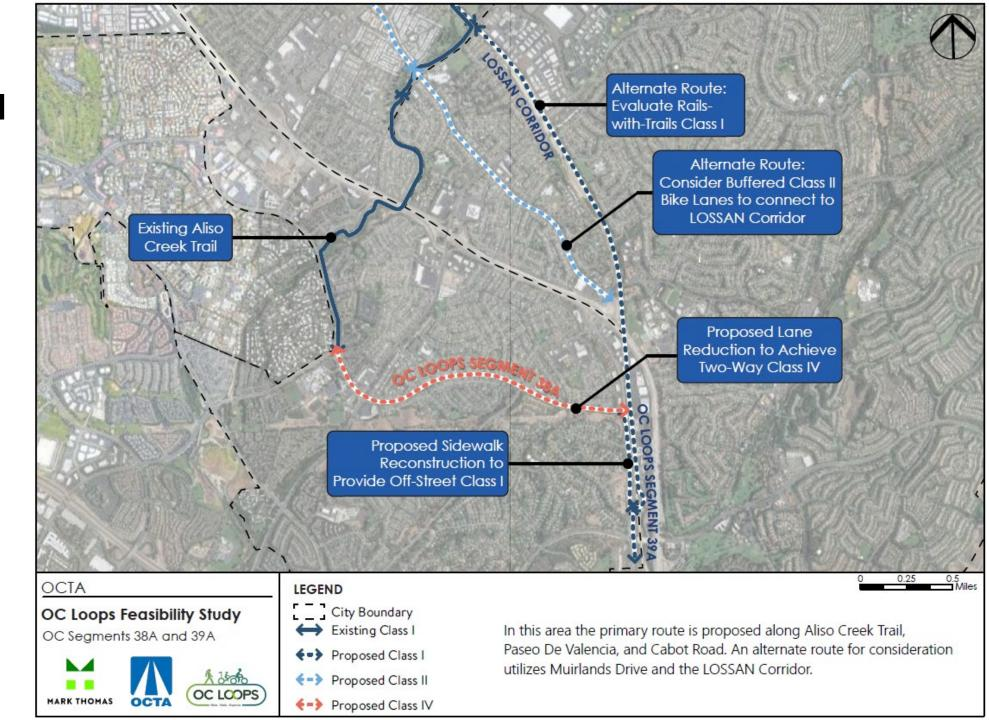
## Which criteria option is most important to you?







#### Laguna Hills Area

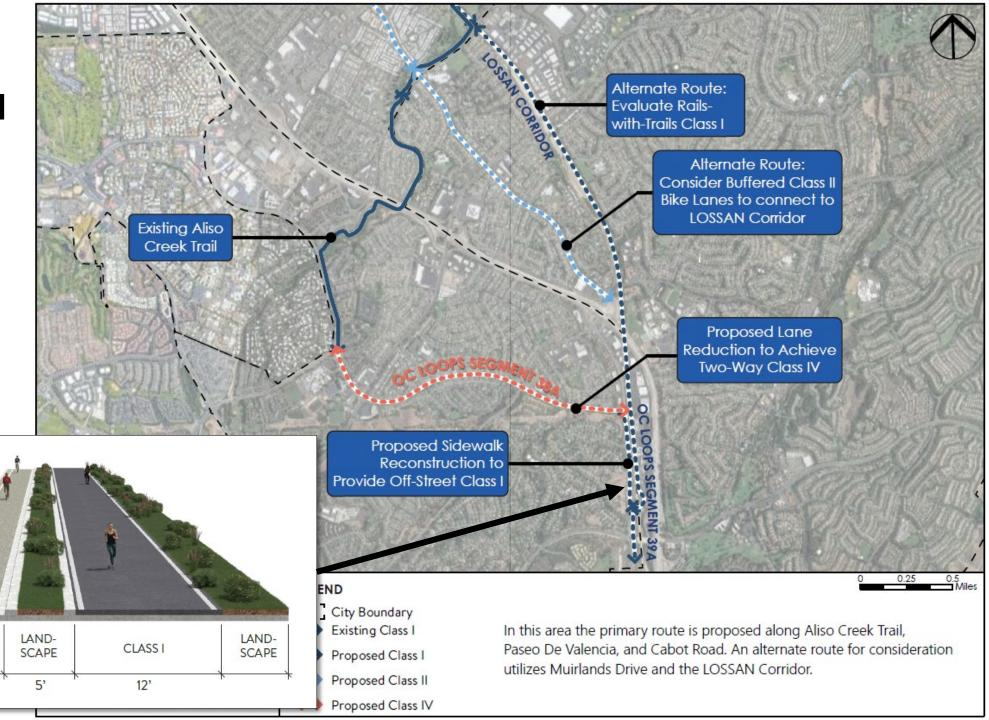


#### Laguna Hills Area

1-WAY

**BIKE LANE** 

6'





Yes

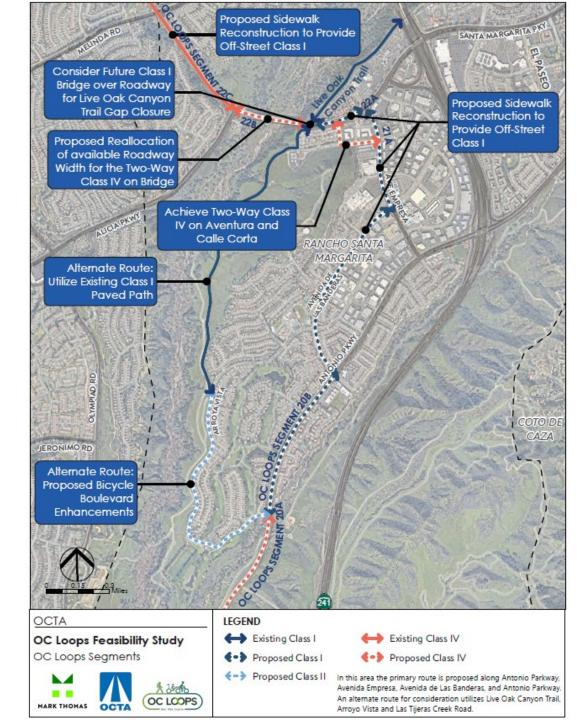
No



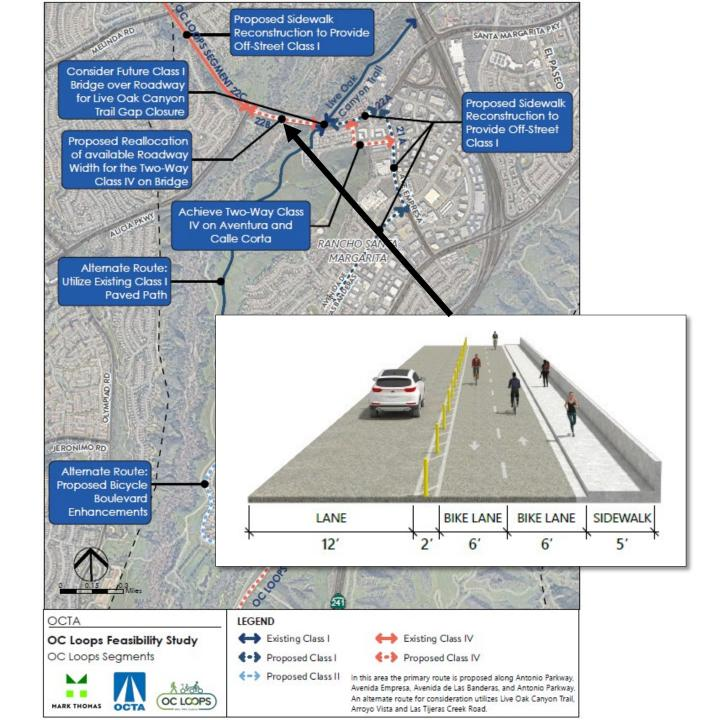





#### Rancho Santa Margarita Area



#### Rancho Santa Margarita Area





Would you ride across the Santa Margarita Parkway Bridge with the proposed modification?

Mentimeter

Yes

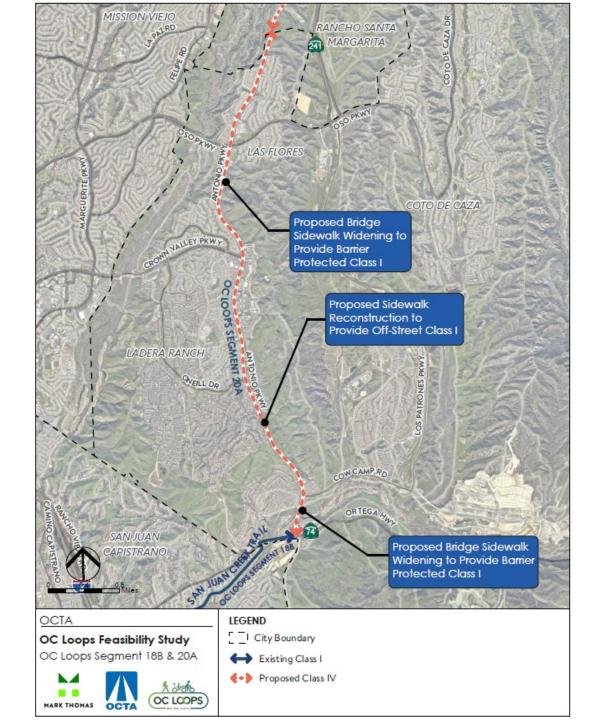
No







#### Ladera Ranch Area



#### Ladera Ranch Area

1-WAY

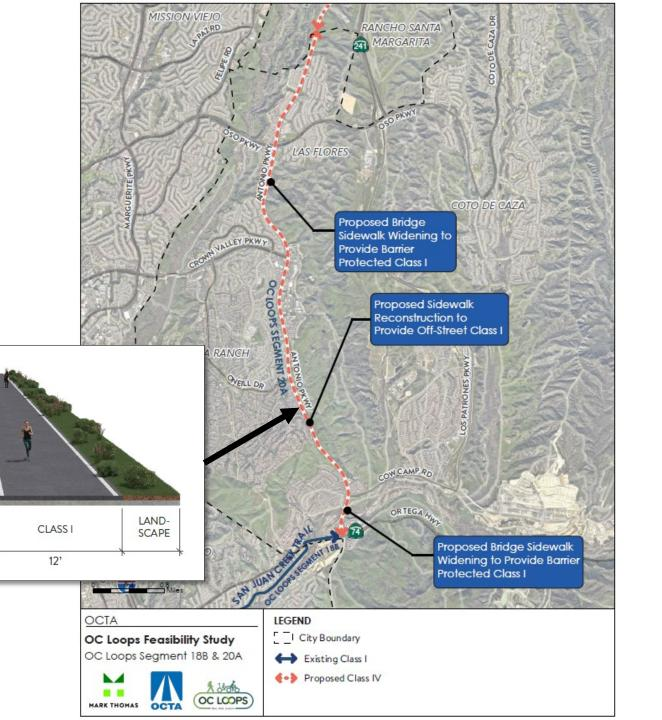
**BIKE LANE** 

6'

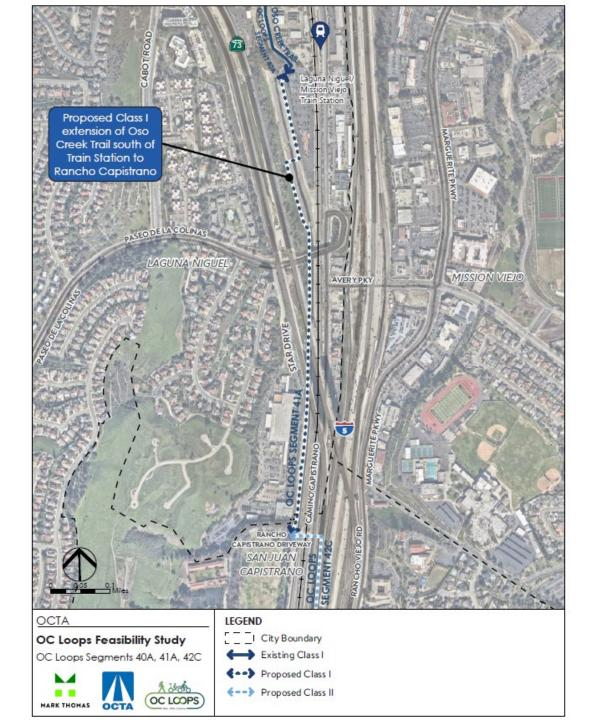
LAND-

SCAPE

5'



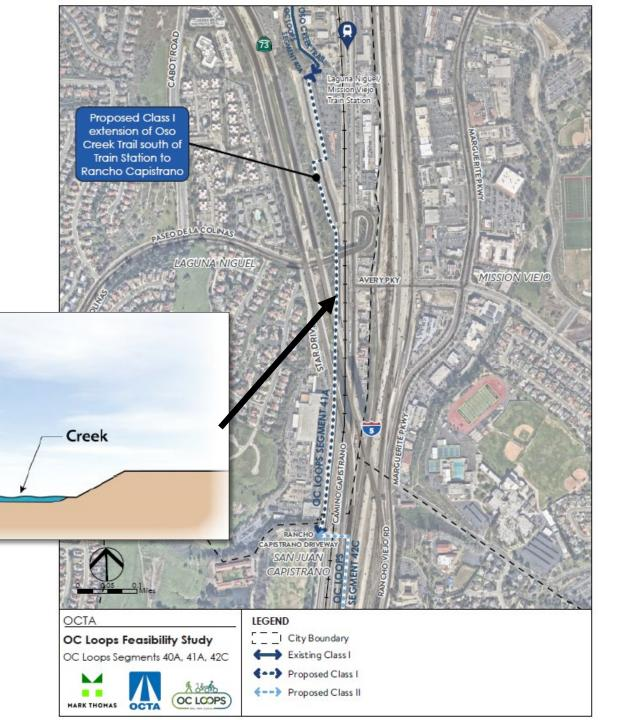
#### Laguna Niguel Area



#### Laguna Niguel Area

Fence

12'



## OC Loops Gap Closure Feasibility Study

Caltrans Grant Funded Project to:

- Leverage Prior Planning Efforts
- Incorporate Public Input
- Collaborate with Local Agencies
- Summarize Bike Gap Closure Ideas
- Identify Funding Needed
- Position for Successful Grants



#### **Next Steps**

- Summary 2023
  - Finalize Feasibility Study
- 2024 & Beyond
  - OCTA Coordinate with Agencies on Grant Pursuits
  - Implementation by Local Agencies



#### Questions & Answers

For additional questions please contact Peter Sotherland at **psotherland@octa.net** 

or

Paul Martin at pmartin@markthomas.com



For additional information please visit the project website at octa.net/bikegapclosure