

#### AGENDA

#### Measure M2 Environmental Oversight Committee

#### **Committee Members**

Lisa Bartlett, Chair
Melanie Schlotterbeck, Vice Chair
Chris Flynn, Caltrans
Brian Goodell, OCTA Board of Directors
Veronica Li, US Army Corps of Engineers
David Mayer, CA Dept. of Fish & Wildlife
Derek McGregor, DMc Engineering
Bev Perry, Civic Engagement Consultant
Dan Silver Endangered Habitats League
Jonathan Snyder, US Fish and Wildlife
Service
John Walsh, CA Wildlife Conservation
Board
Taxpayer Oversight Committee
Representative - Vacant

Orange County Transportation Authority
Conference Room 07
550 South Main Street
Orange, CA

Wednesday August 4, 2021 at 2:30 p.m.

#### **Guidance for Public Access to the Environmental Oversight Committee Meeting**

Governor Gavin Newsom enacted Executive Orders N-25-20 and N-29-20 authorizing a local legislative body to hold public meetings via teleconferencing and make public meetings accessible telephonically or electronically to all members of the public to promote social distancing due to the state and local State of Emergency resulting from the threat of Novel Coronavirus (COVID-19).

In accordance with Executive Order N-29-20, and in order to ensure the safety of the Orange County Transportation Authority (OCTA) Environmental Oversight Committee (EOC) Members and staff and for the purposes of limiting the risk of COVID-19, in-person public participation at public meetings of the OCTA will not be allowed during the time period covered by the above-referenced Executive Orders.

Instead, members of the public can listen to AUDIO live streaming of the EOC meeting by clicking the below link:

#### https://www.youtube.com/channel/UC7z2Ghxg0401t3s5DM9GBng

Public comments may be submitted by emailing them to <a href="mailto:publiccomments@octa.net">publiccomments@octa.net</a>.

If you wish to comment on a specific agenda Item, please identify the Item number in your email. All public comments that are timely received will be part of the public record and distributed to the EOC. Public comments will be made available to the public upon request.

In order to ensure that staff has the ability to provide comments to the EOC Members in a timely manner, please submit your public comments 90 minutes prior to the start time of the EOC meeting date.





#### Measure M2 Environmental Oversight Committee

- 1. Welcome
- 2. Pledge of Allegiance
- 3. Approval of Feb 3, 2021 Minutes
- 4. OCTA Conservation Plan Annual Report Lesley Hill, OCTA

The Natural Community Conservation Plan/Habitat Conservation Plan (Conservation Plan) permit was issued by the Wildlife Agencies in 2017. As a result, the M2 environmental process has been streamlined allowing OCTA to expedite construction of the M2 freeway projects. Annual reports are required as part of the Conservation Planning process. OCTA has completed the third (2018 through 2020) Conservation Plan Annual Report. This report includes the tracking of impacts associated with covered freeway improvement projects and other management and monitoring activities on Preserves, status and activities on the Preserves, progress of the restoration projects, and Conservation Plan administration and public outreach activities. This Annual Report documents activities from January 1 through December 31st, 2020. OCTA is complying and on target with the Conservation Plan commitments. Staff will continue to complete the required objectives in a timely manner. The Annual Report has been reviewed and approved by the Wildlife Agencies and is available to the public on OCTA's website. The full report can be found at: http://www.octa.net/About-OC-Go/OC-Go-Environmental-Programs/Preserve-Management. Additional information as well as the executive summary of this report is attached (Attachment A). Staff will present an overview of the Annual Report content.

## 5. OCTA Preserves' Fire Management Plans Update Lesley Hill, OCTA

As required by the OCTA M2 Natural Community Conservation Plan/Habitat Conservation Plan, OCTA began developing fire management plans (Plans) for the Preserves in 2018. Each Preserve will have its own separate Plan. The Plans will provide guidelines for decision-making at all stages, including fire prevention, pre-fire vegetation management, suppression activities, and post-fire responses that are compatible with conservation and stewardship responsibilities. It is anticipated that these Plans will be completed in 2021. Once completed, they will be shared with the EOC as well as interested stakeholders. Staff will provide a brief overview of the status of these plans. Additional information is attached.





#### Measure M2 Environmental Oversight Committee

#### 6. City Parcel Restoration Project Update

Dan Phu and Lesley Hill, OCTA

The City Parcel Restoration project was funded by OCTA in 2011 to provide approximately 53-acre of riparian corridor, upland coastal sage scrub, oak woodland, and native grassland habitat communities. This project is one of a number of funded restoration projects integrated as a commitment in the OCTA M2 Natural Community Conservation Plan/Habitat Conservation Plan. The project achieved the set success criteria in 2018 and the City of San Juan Capistrano placed a restrictive covenant in 2013 on the 53-acre City Parcel Restoration Project to ensure that the site is protected in perpetuity. The City of San Juan Capistrano recently approached OCTA about potential access to an adjacent parcel that could impact the restrictive covenant area. Staff will provide a brief overview of the status of the project.

#### 7. Federal Highway Administration Case Study

Dan Phu and Lesley Hill, OCTA

In May 2021, the Federal Highway Administration (FHWA) released a case study pertaining to the OCTA EMP as a model for advanced compensatory mitigation. This study highlights the EMP as an example of how transportation and environmental goals can be mutually accomplished. This case study walks through the Eco-Logical framework and details how elements of these efforts align with each of the steps of the Eco-Logical approach. Eco-Logical is a term used by the FHWA to describe an approach designed to help transportation, resource, and regulatory agencies integrate their infrastructure development and conservation planning processes and arrive at a joint set of environmental priorities. The case study is included as Attachment B. Staff will provide a summary of this study during the meeting.

#### 8. Hikes and Equestrian Rides

Marissa Espino, OCTA

The docent-led hike and equestrian ride events are planned to return starting in September. Staff will continue to monitor the impacts of COVID-19 and determine if there is any new health agency guidance on public gatherings in the future.

#### 9. Public Comments

- 10. Committee Member Reports
- 11. Next Meeting November 3, 2021
- 12. Adjournment





### **Minutes**

#### Measure M2 Environmental Oversight Committee

#### **Committee Members**

Lisa Bartlett, Chairman
Melanie Schlotterbeck, Vice Chair
Chris Flynn, Caltrans District 12
Brian Goodell, OCTA Board of Directors
Veronica Li, US Army Corp of Engineers
Derek McGregor, DMc Engineering
Bev Perry, Civic Engagement Consultant
Dan Silver, Endangered Habitats League
Jonathan Snyder, US Fish & Wildlife
John Walsh, CA Wildlife Conserv. Board

Orange County Transportation Authority
Via Teleconference
Wednesday, February 3, 2021 at 2:30pm

#### Member(s) Absent

David Mayer, CA Dept. of Fish & Wildlife Dr. Pauline Merry, Taxpayers Oversight Comm.

#### 1. Welcome

Chair Lisa Bartlett call the Environmental Oversight Committee (EOC) meeting to order. Chair Bartlett went over meeting protocols and asked Marissa Espino to take roll call attendance.

Chair Lisa Bartlett introduced new EOC member and OCTA Board Member Brian Goodell from the City of Mission Viejo.

#### 2. Pledge of Allegiance

Chair Lisa Bartlett led the Pledge of Allegiance.

#### 3. Approval of August 5, 2020 Minutes

Chairman Lisa Bartlett asked if there are any additions or corrections to the August 5, 2021 EOC minutes. Vice Chair Melanie Schlotterbeck said on page three, second paragraph it says she is a member of Hills for Everyone. She is a consultant. She asked that the letter "s" be added to Chino Hill in the second sentence.

A motion was made by Vice Chair Melanie Schlotterbeck, seconded by Bev Perry and passed unanimously to approve the August 5, 2020 EOC meeting minutes with changes.

#### 4. Environmental Mitigation Program Endowment Fund Investment Report

Dan Phu said each year staff provides an update on the Environmental Mitigation Program Endowment Fund Investment Report. Dan then introduced Robert Davis of OCTA's Treasury and Public Finance Department. Robert provided a status of the endowment fund for the quarter ending September 30, 2020. He provided background on the fund. Based on the September reports provided by the foundation, assets in the endowment pool were \$1.14B and the foundation assets were \$2.03B for the quarter. Robert said OCTA deposits approximately \$2.9M to the fund on an annual basis. He said OCTA's total balance for the quarter ending September 30, 2020 with the foundation was approximately \$16,046,000, which exceeds the fiscal year 2021 target by approximately \$44,000. If the fund continues to grow at this rate, it will exceed the target for this fiscal year. Robert said overall the fund is on track to reach the goal of \$46.2M by the end of the funding period.

#### 5. Fires Update

Lesley provided an overview of recent wildfires in Orange County and the impact on OCTA Preserves. She said on October 26 two wildfires broke out – the Silverado and Blue Ridge Fires – and on December 2 the Bond Fire started. Together these fires burned over 33 acres. These fires threatened several preserves and affected three of OCTA's restoration projects. The Silverado fire impacted three restoration projects – the Agua Chinon, Bee Flat and West Loma Restoration Projects. The Blue Ridge Fire did not impact any preserves but just missed the North Coal Canyon Restoration Project. The Bond Fire came right up to the Silverado Fire, but it did burn a bit of the Bee Flat Restoration Project and a good portion of the West Loma Restoration Project. Lesley provided a matrix of the costs of the projects. She said the Bee Flat project will not incur additional costs. Staff is working through the costs and strategies associated with the damage to the Agua Chinon and West Loma projects

#### 6. Irvine Ranch Conservancy (IRC) Restoration Projects Update

Lesley Hill introduced Michael O'Connell, President and CEO of the Irvine Ranch Conservancy. Michael provided information on the IRC and the restoration projects. He started with the Bee Flat Restoration Project. He showed pictures of the habitat before the recent wildfires, and said a healthy habitat should come back after being burned. Next, he said the Silverado Restoration Project is on track to meet success criteria in 2021 barring any more fires. The Agua Chinon Restoration Project is adjacent to the Orange County Waste and Recycling mitigation project. OCTA has a smaller portion of the overall project. This project was on track to meet the success criteria, but the entire project was burned. He said it will take a couple years to get it back on track for final sign-off. The West Loma Restoration Project was hit by the Bond Fire and it was completely burned. This project should recover well because work was done to rid the area of weeds and leave the native plants. Michael talked about the

devastation that dozer lines have on the projects. He said there is a lot of erosion associated with these projects after burns. The IRC will be doing reseeding to help, and supplemental irrigation will be needed. In Agua Chinon there will be oak reseeding done. Weeding will need to be done in these burn areas. Michael said wildlife management agencies will most likely be changing their wildlife expectations for the burn areas.

#### **Committee Member Comments:**

Chair Bartlett asked about vertical posts on slide 26. Michael O'Connell said they are tree tubes with oaks and other woody trees inside. The tubes protect the trees from deer and creates warmth for the buds to grow. The tubs come off when the trees are strong enough. He said when a tree seed or acorn falls the chance of it becoming a tree are one in a million, so this is how we protect it.

Vice Chair Melanie Schlotterbeck asked about the funding for these projects and wondered if contingency funds would pay for the damage. Lesley Hill said there are some contingency funds built in, but they have been eaten up by recent droughts and were not big enough amounts to cover the damage done by the wildfires. She said on the preserves, fires are anticipated and covered within the endowments.

Vice Chair Melanie Schlotterbeck said she hopes the IRC is documenting the recovery process. She would like OCTA Staff to flag this item to be shown to the EOC in one-year from now, so the EOC can see how the recovery process is going and how it can be learned from. Michael O'Connell said the IRC is using a scientific landscape approach to restoration to make restoration dollars go further. He said this is an experiment that has been forced upon us and the IRC will lean on it and document everything. They will use burned land that is not being restored as a control. The IRC will publish papers on all of this. Michael said it might take a couple years before we really know if the land is healthy. It may look like weeds are taking over, but then some years later the native plants come back.

Melanie Schlotterbeck asked if soil samples are being done to determine if mycorrhizae in the soil needs to be replenished. Robert Freeze (IRC) said the IRC is not planning on sampling the soil mycorrhizae. He said from his research the impacts of extreme heat only go about an inch. There should be enough healthy mycorrhizae below that in the soil. He said it would be interesting to look at, but the priority will be managing the vegetation over the next years.

Dan Silver asked what it means for the mitigation credits. Jonathan Snyder noted the credits that have already been signed-off on, OCTA has those credits, but the areas that have not been signed-off on, OCTA would still be on the "on-the-hook" to continue the work to bring them up to the standards. IRC will continue to manage the sites. Lesley Hill thanked the wildlife agencies and the IRC for their responsiveness, partnership, and flexibility on these matters. She said it has felt like a great collaboration.

Bev Perry asked if OCTA can take some of the excess endowment fund money to help pay for these sorts of impacts since there is not enough contingency funds for the restoration projects. Dan Phu noted that the endowment funds that were just discussed were meant to be a closed system to help establish sufficient funds (up to a total of \$46.5M) to later create individual Preserve endowments for management purposes. As far as what has happened to the IRC project, OCTA is able to absorb some of the financial impacts with the existing revenues under Measure M2.

Chair Bartlett asked Dan to confirm if it's a non-wasting endowment; Dan confirmed that a non-wasting endowment will be established.

#### 7. OCTA Preserves' Fire Management Plans (FMP) Update

Lesley Hill provided background on the OCTA Preserves' FMPs. She introduced Carol Rice of Wildland Res. Mgt. who provided an update. Carol said this is the second progress report of a project that will conclude in 2021. She and her team have just about completed an FMP for the Silverado Chapparal Preserve, which will serve as a template for the rest of the preserves. Carol provided background on the development of the FMPs to date. She said during recent fire activity the Silverado Chapparal Preserve was threatened and Orange County Fire Authority (OCFA) referenced the draft FMP including a sensitive resources map. The team has submitted a draft FMP for the Trabuco Rose Preserve and expects to be finished in 2021.

#### **Committee Member Comments:**

Vice Chair Melanie Schlotterbeck asked if the target completion date of 2021 is for all the preserves. Carol Rice said the intention is for all the plans to be completed in 2021.

Brian Goodell asked if he could get a copy of the Trabuco Rose FMP. Carol Rice said the Silverado Chaparral would probably be the most beneficial because it has gone through all the reviews. Lesley Hill said they will all be shared and distributed to the EOC when they are complete.

Derek McGregor asked who has the final approval. Lesley Hill said because the FMPs are a requirement of the Conservation Plan and the Resource Management Plans, staff is working closely with the wildlife management agencies and will get their sign-off. She said the document itself will have OCFA as well as OCTA sign-off on the FMPs. She said they do not technically need OCTA Board approval.

#### 8. Hikes and Equestrian Rides

Marissa Espino said the recent hikes/rides have been cancelled due to statewide executive orders. OCTA will release the revised 2021 Wilderness Preserve Hiking and Equestrian Riding Tour calendar once the order has been lifted and in-person outreach and events resume. Currently all OCTA public/community meetings are being conducted virtually at this time for the health and safety of everyone. Marissa said

OCTA has been talking to some of the equestrian community members and there is a plan to extend the trail to some of the fire trails already established on the preserves once the rides resume.

#### 9. Public Comments

Marissa Espino said a public comment was received regarding Item 8 from David Seroski on February 3, 2021 at 11:22 am and was emailed to EOC members at 2:25 pm February 3, 2021 and will be retained as part of the record.

#### **10. Committee Member Reports**

Chair Lisa Bartlett mentioned the OCTA Board of Directors has one opening for a public member. She said OCTA is looking to fill the gaps and said it would be great to have a member with an environmental or air quality background. If you or anyone you know would be interested, please apply.

Vice Chair Melanie Schlotterbeck thanked staff for making these meetings happen virtually. She also welcomed new committee member Brian Goodell and offered to chat with him about the environmental community and the work with OCTA. Chair Lisa Bartlett said Vice Chair Schlotterbeck has a wealth of knowledge. Brian Goodell said he met with staff yesterday and received an abundance of information and would meet with Vice Chair Schlotterbeck in the future.

#### 11. Next Meeting - May 5, 2021

Chairman Lisa Bartlett thanked all in attendance and said the next meeting is scheduled for May 5, 2021.

#### 12. Adjournment

The meeting adjourned at 3:40 p.m.



#### August 4, 2021

**To:** Environmental Oversight Committee

**From:** Orange County Transportation Authority Staff

**Subject:** August Environmental Oversight Committee Information Items

(Items 4 - 7)

#### Item 4 – OCTA Conservation Plan Annual Report

The Orange County Transportation Authority has developed a Conservation Plan; acquired conservation properties/Preserves; and funded habitat restoration projects to mitigate the impacts of Measure M2 freeway projects. The Conservation Plan permit was issued by the Wildlife Agencies in 2017. As a result, the M2 environmental process has been streamlined allowing OCTA to expedite the M2 freeway projects. The executive summary for the third Annual Report is provided as Attachment B. This summary includes the tracking of impacts associated with covered freeway improvement projects and other management and monitoring activities on Preserves, status and activities on the Preserves, progress of the restoration projects, and Plan administration and public outreach activities.

This Annual Report documents activities from January 1 through December 31, 2020, OCTA is complying and on target with the Conservation Plan commitments. Some of the notable activities from 2020 include:

- construction of three freeway projects; and
- completion of one restoration project; and wildfire damage to three restoration project and;
- continued management of the Preserves including the treatment of targeted invasive weeds and pests and;

the on-going effort to develop the fire management plans, conservation easements and endowment for the Preserves. OCTA will continue with its' efforts to complete the required Conservation Plan objectives in a timely manner. The Annual Report has been reviewed and approved by the Wildlife Agencies and is available to the public on OCTA's website. It can be found at:

http://www.octa.net/About-OC-Go/OC-Go-Environmental-Programs/Preserve-Management/.

#### Item 5 – OCTA Preserves' Fire Management Plans Update

As required by the Conservation Plan, OCTA began developing fire management plans (Plans) for the Preserves in 2018. Each Preserve is to have its own Plan which is approved by the respective fire authority as well as the Wildlife Agencies. The Plans will provide guidelines for decision-making at all stages, including fire prevention, pre-fire vegetation management, suppression activities, and post-fire responses that are compatible with conservation and stewardship responsibilities. This includes the annual vegetation thinning on the Preserves near homes and maintenance of vegetation on the access roads already committed to with the Preserve Resource Management Plans. The consultant preparing these Plans provided an overview of the proposed content and process to the EOC at the February 2021 meeting.

The Draft Silverado Chaparral Preserve Fire Management Plan (the first Plan) and has been reviewed and approved by Orange County Fire Authority (OCFA) and is pending approval from the Wildlife Agencies. The review and approval of this first Plan is key to developing and streamlining the remaining Plans. In addition, the fire modeling and suggested fire prevention measures have been identified and supported by OCFA for the remaining Preserves. It is anticipated that these Plans will be completed in 2021. Once complete, they will also be available to the EOC as well as publicly available on OCTA's website.

#### Item 6 – City Parcel Restoration Project Update

In 2011, OCTA funded the City Parcel Restoration project to provide approximately 53-acre of riparian corridor, upland coastal sage scrub, oak woodland, and native grassland habitat communities. This project is one of a number of funded restoration projects integrated as a commitment in the OCTA M2 Natural Community Conservation Plan/Habitat Conservation Plan. The project achieved the established success criteria in 2018 and the City of San Juan Capistrano placed a restrictive covenant in 2013 on the 53-acre City Parcel Restoration Project to ensure that the site is protected in perpetuity. A restrictive covenant is a tool that imposes constraints on the use of land so that the characteristics of the land will be preserved in perpetuity. The City of San Juan Capistrano recently approached OCTA about potential access to an adjacent parcel that could impact the restrictive covenant area. Staff will provide a brief overview of the status of the project.

#### Item 7 – Federal Highway Administration Case Study

In May 2021, the Federal Highway Administration released a case study pertaining to the OCTA EMP as a model for advanced compensatory mitigation. This study highlights the EMP as an example of how transportation and environmental goals can be mutually accomplished through a successful partnership. The OCTA case study is one case in a series that highlights how transportation agencies around the country are implementing the nine steps of Eco-Logical. This study walks through the Eco-Logical framework and details how elements of the EMP aligns with each of the steps of the Eco-Logical approach. The case study is included as Attachment B.

#### Attachments:

- A. OCTA M2 Natural Community Conservation Plan/Habitat Conservation Plan 2020 Annual Report Executive Summary
- B. 2021 Federal Highway Administration Case Study

# M2 NATURAL COMMUNITY CONSERVATION PLAN/HABITAT CONSERVATION PLAN — 2020 ANNUAL REPORT



#### Prepared by:

Orange County Transportation Authority 550 South Main Street, PO Box 14184 Orange, CA 92863

Contact: Lesley Hill 714-560-5759



June 2021



## **Contents**

|          |   |   | Page |  |  |
|----------|---|---|------|--|--|
| Executiv | ve Sumn                                       | nary  | ES-1 |  |  |
| Trac     | Tracking Impacts from Covered Activities ES-1 |   |      |  |  |
| ОСТ      | ΓA Presei                                     | ves   | ES-2 |  |  |
| ОСТ      | ΓA-Funde                                      | ed Restoration Projects   | ES-2 |  |  |
| Add      | litional C                                    | onditions for Coverage  | ES-2 |  |  |
| Pub      | lic Outre                                     | ach   | ES-4 |  |  |
| Plar     | ո Fundin                                      | g   | ES-4 |  |  |
| Plar     | n Admini                                      | stration  | ES-4 |  |  |
| Chapter  | r 1 Backg                                     | round and Introduction  | 1-1  |  |  |
| 1.1      | Backg   | round   | 1-1  |  |  |
| 1.2      | Introd  | Introduction1-:   |      |  |  |
| 1.3      | Comp  | liance Matrix   | 1-1  |  |  |
| Chapter  | r 2 Track                                     | ing Impacts from Covered Activities                                   | 2-1  |  |  |
| 2.1      | Cover   | Covered Freeway Improvement Projects                                  |      |  |  |
|          | 2.1.1   | Status of OCTA M2 Freeway Improvement Projects                        | 2-1  |  |  |
|          | 2.1.2   | Tracking of Habitat Impacts from Covered Freeway Improvement Projects | 2-5  |  |  |
|          | 2.1.3   | Consistency Determinations for Covered Freeway Improvement Projects   | 2-6  |  |  |
| 2.2      | Tracki  | ng for Covered Plant Species Policy                                   | 2-7  |  |  |
|          | 2.2.1   | Covered Plant Species Credits/Debits Ledger                           | 2-7  |  |  |
| 2.3      | Tracki  | ng Impacts on Habitat Types Resulting from Covered Activities within  |      |  |  |
|          | Preser  | ves   | 2-11 |  |  |
| 2.4      | Maint   | aining Rough Proportionality  | 2-11 |  |  |
| Chapter  | r 3 OCTA                                      | Preserves   | 3-1  |  |  |
| 3.1      | Introd  | uction  | 3-1  |  |  |
| 3.2      | Preser  | ves Status  | 3-1  |  |  |
|          | 3.2.1   | Bobcat Ridge Preserve   | 3-2  |  |  |
|          | 3.2.2   | Eagle Ridge Preserve  | 3-6  |  |  |
|          | 3.2.3   | Live Oak Creek Preserve   | 3-9  |  |  |
|          | 3.2.4   | Pacific Horizon Preserve  | 3-12 |  |  |
|          | 3.2.5   | Silverado Chaparral Preserve  | 3-16 |  |  |
|          | 3.2.6   | Trabuco Rose Preserve   | 3-19 |  |  |
|          | 3.2.7   | Wren's View Preserve  | 3-25 |  |  |
| 3.3      | OCTA  | Preserve-Wide Actions   | 3-30 |  |  |

i

|         | 3.3.1                    | Vegetation Cover Quantitative and Qualitative Monitoring          | 3-30 |  |
|---------|--------------------------|---|------|--|
| Chapter | 4 OCTA-                  | Funded Restoration Projects                                       | 4-1  |  |
| 4.1     | Introdu                  | uction  | 4-1  |  |
| 4.2     | Restor                   | 4-2   |      |  |
|         | 4.2.1                    | Agua Chinon/Bee Flat Canyon                                       | 4-2  |  |
|         | 4.2.2                    | Big Bend  | 4-4  |  |
|         | 4.2.3                    | City Parcel   | 4-5  |  |
|         | 4.2.4                    | Fairview Park   | 4-6  |  |
|         | 4.2.5                    | UCI Ecological Reserve  | 4-8  |  |
|         | 4.2.6                    | Aliso Creek   | 4-10 |  |
|         | 4.2.7                    | Chino Hills State Park  | 4-11 |  |
|         | 4.2.8                    | Harriet Weider Regional Park                                      | 4-13 |  |
|         | 4.2.9                    | Lower Silverado Canyon  | 4-14 |  |
|         | 4.2.10                   | North Coal Canyon   | 4-16 |  |
|         | 4.2.11                   | West Loma   | 4-17 |  |
|         | 4.2.12                   | USFS Dam Removal  | 4-19 |  |
| Chapter | 5 Additi                 | onal Conditions for Coverage                                      | 5-1  |  |
| 5.1     | Introduction             |   | 5-1  |  |
|         | 5.1.1                    | Arroyo Chub   | 5-1  |  |
|         | 5.1.2                    | Many-stemmed Dudleya  | 5-1  |  |
| Chapter | 6 Public                 | Outreach  | 6-1  |  |
| 6.1     | Public Outreach Overview |   | 6-1  |  |
|         | 6.1.1                    | EMP Public Outreach Events and Meetings                           | 6-1  |  |
|         | 6.1.2                    | Preserve-Specific Public Outreach Events                          | 6-2  |  |
|         | 6.1.3                    | Regional Coordination and Collaboration                           | 6-2  |  |
| Chapter | 7 Plan F                 | unding  | 7-1  |  |
| 7.1     | Summa                    | ary of Endowment Process  | 7-1  |  |
| 7.2     | Curren                   | t Status of Endowment Funding                                     | 7-2  |  |
| Chapter | 8 Plan A                 | dministration   | 8-1  |  |
| 8.1     | NCCP/I                   | HCP Administrator   | 8-1  |  |
| 8.2     | Minor                    | Minor Modifications to Plan, Permits, and Implementing Agreement8 |      |  |
| 8.3     | Minor                    | or Major Amendments to the Plan                                   | 8-1  |  |
| 8.4     | Change                   | ed Circumstances  | 8-2  |  |
| Chapter | 9 Refere                 | ences   | 9-1  |  |

Appendix A Covered Freeway Improvement Projects Habitat Tracking Ledger
 Appendix B Annual Schedule for Effectiveness Monitoring
 Appendix C Biological Monitoring Report for OCTA M2 Preserves: Trabuco Rose, Pacific Horizon, Bobcat Ridge, Silverado Chaparral, Wren's View, Live Oak Creek, and Eagle Ridge April 2021
 Appendix D 2020 Summary Letter for Maintenance Activities Performed on OCTA Preserves (RECON Number 9779)

## **Tables**

| Table  |   | Page    |
|--------|---|---------|
| 1-1    | M2 NCCP/HCP Compliance Matrix   | 1-2     |
| 2-1    | OCTA M2 Freeway Improvement Projects Status                                       | 2-2     |
| 2-2    | OCTA M2 Freeway Improvement Project Program-to-Date Habitat Impact Tracking Sheet | 2-6     |
| 2-3    | OCTA M2 Freeway Improvement Project Consistency Determinations                    | 2-7     |
| 2-4    | Covered Plant Species Credits and Debits Ledger                                   | 2-8     |
| 2-5    | Rough Proportionality of Impacts and Conservation Credits Ledger                  | 2-13    |
| 2-6    | Conservation Credits Achieved to Date   | 2-13    |
| 3-1    | OCTA Preserves  | 3-1     |
| 4-1    | OCTA-Funded Restoration Projects – Rounds 1 and 2                                 | 4-1     |
| 6-1    | EMP Public Outreach Events 2014–2018  | 6-1     |
| 6-2    | Preserve-Specific Public Outreach Events 2014–2018                                | 6-2     |
| 6-3    | Collaboration with Regional Management and Monitoring Programs 2013–2             | .0186-2 |
| A-1    | Covered Freeway Project Habitat Impact Tracking Ledger                            | A-1     |
| A-2    | Status of Restoration Activities for Temporary Impacts from Covered Freewa        | •       |
| B-1    | Annual Schedule for Effectiveness Monitoring on OCTA Preserves                    | B-1     |
|        |   | Figures |
| Figure |   | Page    |
| 1      | OCTA M2 NCCP/HCP Preserves and Funded Restoration Projects                        | ES-3    |

## **Acronyms and Definitions**

ACOE - Army Corps of Engineers

CAC - Citizen Advisory Committee

Caltrans – California Department of Transportation

CCC - California Coastal Commission

CCF - California Community Foundation

CDFW - California Department of Fish and Wildlife

CEs - Conservation Easements

CHSP - Chino Hills State Park

CNDDB - California Natural Diversity Database

COI - Certificate of Inclusion

CSS - Coastal Sage Scrub

ECR - Environmental Commitment Report

EFM - Endowment Fund Manager

EMP - Environmental Mitigation Program

EOC – Environmental Oversight Committee. The EOC is made up of two OCTA Board members and representatives from Caltrans, the Wildlife Agencies, ACOE, environmental groups, and the public. The EOC makes recommendations on the allocation of environmental freeway mitigation funds and monitors the execution of a master agreements between OCTA and state and federal resource agencies.

ESA - Endangered Species Act

FMP - Fire Management Plan

GIS - geographic information system

GLA - Glen Lukos Associates

GSOB - Gold Spotted Oak Borer (beetle)

HCP - Habitat Conservation Plan

HMMP – Habitat Mitigation Monitoring Plan

I - Interstate

IA - Implementing Agreement

IRC - Irvine Ranch Conservancy

ISHB - Invasive shot hole borer

ISMP – Invasive Species Management Plan

M2 - The renewed Measure M (or Measure M2)

M2 NCCP/HCP – OCTA M2 Natural Communities Conservation Plan / Habitat Conservation Plan adopted on November 2017. Also referred as Plan.

NCC - Natural Communities Coalition

NCCP - Natural Community Conservation Plan

NCCPA - Natural Community Conservation Plan Act

OC - Orange County

OC Parks - Orange County Parks

OCTA – Orange County Transportation Authority

RMP - Resource Management Plan

SARP – Santa Ana River Mainstem Project

SCAG - Southern California Association of Governments

SR - State Route

TCA - Transportation Corridor Agencies

TOC - Taxpayer Oversight Committee

UCI - University of California Irvine

USFS - United States Forest Service

USFWS - U.S. Fish and Wildlife Service

Wildlife Agencies – the California Department of Fish and Wildlife (CDFW) and U.S. Fish and Wildlife Service (USFWS), collectively referred to as the Wildlife Agencies

This is the third Annual Report for the Orange County Transportation Authority (OCTA) M2 Natural Community Conservation Plan/Habitat Conservation Plan (NCCP/HCP or Plan), covering all activities between January 1, 2020 and December 31, 2020. This report summarizes the tracking of impacts associated with covered freeway improvement projects and other management and monitoring activities on Preserves (Covered Activities), status and activities on the OCTA Preserves, progress on the implementation of OCTA-funded restoration projects, and additional Plan administration and public outreach activities. This Annual Report has been reviewed and approved by the California Department of Fish and Wildlife (CDFW) and U.S. Fish and Wildlife Service (USFWS), collectively referred to as the Wildlife Agencies. In addition, this Annual Report is presented to the OCTA Environmental Oversight Committee (EOC) and is available for a public review.

## **Tracking Impacts from Covered Activities**

OCTA keeps an accounting of the Plan-to-date impacts on habitat types from all covered freeway improvement projects to ensure impacts stay within the caps established within the Plan. To date, a total of **9.2 acres of habitat impacts have been authorized relative to a cap of 141.0 acres**. In addition, OCTA uses a consistency determination checklist to evaluate how and when avoidance and minimization measures are implemented on covered freeway improvement projects. No projects had consistency determinations drafted, modified, or completed within the timeframe of this Annual Report. Other tracking requirements include:

- Tracking for Covered Plant Species Policy OCTA tracks the credits for covered plant species protection (on Preserves) and restoration/enhancement (restoration projects) relative to allowable impacts. The Plan-to-date balance for each plant species is net positive (intermediate mariposa lily [+1303], many-stemmed dudleya [+180], southern tarplant [+8,377 + 1 acre]).
- Tracking Impacts on Habitat Types Resulting from Covered Activities within Preserves The Plan establishes a cap that no more than 13 acres (approximately 1%) of the natural habitat within the OCTA Preserves will be impacted by Preserve management activities. To date, no measurable permanent impacts have been recorded on the Preserves.
- Maintaining Rough Proportionality The Plan requires implementation of conservation measures
  roughly proportional in time and extent to impacts on natural communities and Covered Species.
  To date, three restoration projects, Big Bend, City Parcel and Bee Flat, have received sign-off from
  the Wildlife Agencies as meeting their success criteria and have achieved conservation credits
  that keeps the Plan ahead of allowable impacts.

#### **OCTA Preserves**

OCTA acquired seven properties resulting in the protection of 1,2361 acres of natural habitat (see Figure 1). In all instances, the seven Preserves are located within priority conservation areas and immediately adjacent to other protected lands. These Preserves add to the protection of large blocks of natural open space in areas important for regional conservation. OCTA has completed Resource Management Plans (RMPs) for each Preserve that includes Preserve-specific goals and objectives and define an appropriate level of public access and trail use consistent with protection of biological resources. It is anticipated that Conservation Easements will be completed and recorded in the near future. Currently each Preserve is being managed by OCTA. OCTA is working to identify and transition to long-term Preserve Managers in the near future. OCTA has contracted with the following consulting firms to support Preserve management: (1) Glenn Lukos Associates to provide biological monitoring, prepare invasive species management plans, and assist with public outreach events, (2) RECON Environmental to support general Preserve stewardship including maintenance of access roads, tree trimming, and control of public access, (3) Wildland Res Mgt to complete Fire Management Plans (FMPs), and (4) ICF to assist with general program needs including the development of the Conservation Easements. OCTA has hosted numerous Preserve-specific outreach events to educate the public about property value and access and plans to continue this process in the near term as part of a managed access approach. No fires or major events have occurred on the Preserves in 2020, although a level of trespassing and vandalism continues to occur requiring ongoing monitoring and enforcement.

## **OCTA-Funded Restoration Projects**

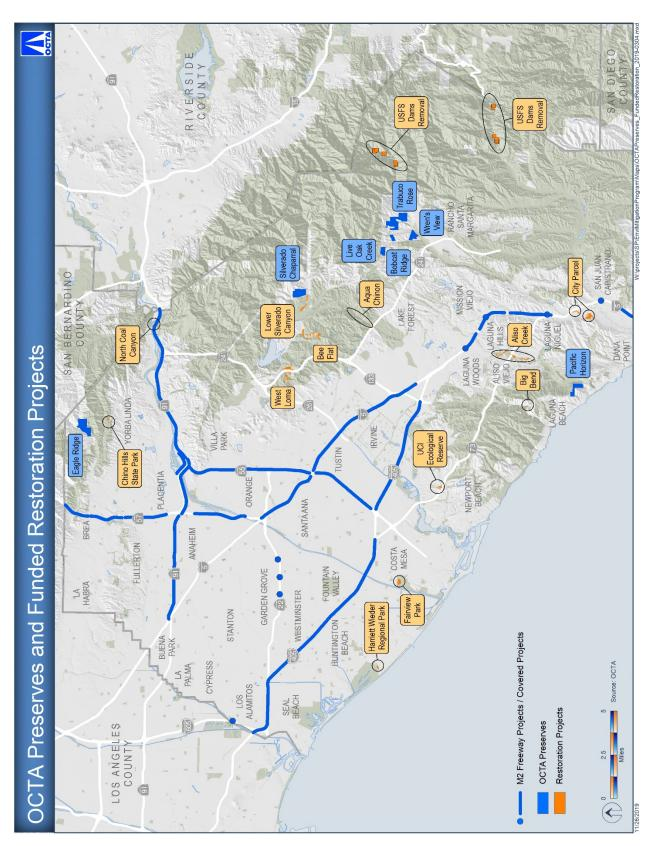
OCTA has approved funding for 11 restoration projects and a check dam removal project that will result in over 350 acres of restored habitats and improvement to habitat functions for Covered Species. The restoration projects occur throughout the Plan Area in core habitat areas and within key habitat linkages and riparian corridors (see Figure 1). The restoration projects are on lands that are currently managed and will enhance habitat for Covered Species. OCTA is working with the restoration project sponsors to complete implementation and monitoring of the restoration activities and achieve sign-off from the Wildlife Agencies that the restoration projects meet their success criteria. Each restoration project is at different stages of the process. Wildfires in late 2020, impacted three OCTA funded restoration projects. To date, 3 of the 11 restoration projects have obtained sign-off.

## **Additional Conditions for Coverage**

As part of the Conservation Analysis (Chapter 6) in the Plan, there were two Covered Species, arroyo chub and many-stemmed dudleya, noted for additional conditions for coverage above and beyond the acquisition of the OCTA Preserves and funding of restoration projects. In 2017, the EOC and Wildlife Agencies approved OCTA to fund the United States Forest Service Dam Removal restoration project

<sup>&</sup>lt;sup>1</sup> The acreage of natural habitat preserved is based on best available information using during the preparation of RMPs and may be slightly different from acreages reported in the M2 NCCP/HCP.

Figure 1 - OCTA M2 NCCP/HCP Preserves and Funded Restoration Projects



that, when complete, will satisfy the conditions for coverage of arroyo chub. Work began in 2018 and was completed in 2020. A total of 14 dams were removed using the funds provided by OCTA. For many-stemmed dudleya, OCTA is currently taking steps to protect and enhance an existing population of many-stemmed dudleya on the Pacific Horizon Preserve with the hope that it will expand to help meet or will meet the criteria needed to achieve coverage for many-stemmed dudleya.

#### **Public Outreach**

OCTA has been committed to transparency in how the M2 funds have been and are being used to implement the Plan and the broader Environmental Mitigation Program (EMP). OCTA has conducted a variety of public outreach activities aimed at informing and engaging the public on the overall EMP as well as Preserve-specific issues and events. These have included public meetings during the preparation of the Preserve RMPs, maintaining a website with information and documents related to the program, and engaging in various outreach efforts and encouraging volunteer programs. Many events planned for 2020 were impacted due to stay at home orders and restrictions relating to the COVID-19 epidemic. In 2020, OCTA participated in 3 EMP public outreach events and meetings and 2 Preserve-specific public outreach events.

## **Plan Funding**

The primary source of funding for the Plan will derive from the M2 transportation sales tax designed to raise money to improve Orange County's transportation system. As part of the M2 sales tax initiative, at least 5% of the revenues from the freeway program will be set aside for the M2 EMP revenues. There are sufficient funds available through the M2 EMP to cover the development and implementation of the Plan. OCTA is currently in a 12-15 year process to accumulate and establish an endowment that will provide a long-term funding source to cover ongoing Preserve management and monitoring, adaptive management, and responses to changed circumstances, in perpetuity. In the short-term, the current M2 EMP revenue stream is used to cover Plan implementation and administration.

### **Plan Administration**

OCTA is responsible for implementing the Plan and staffing an NCCP/HCP Administrator position. OCTA has designated Lesley Hill as the NCCP/HCP Administrator. Her role includes overseeing Preserve management and monitoring, coordinating with restoration project sponsors, serving as the primary point of contact with the Wildlife Agencies, ensuring avoidance and minimization measures are implemented pursuant to the Plan, tracking impacts and conservation, assisting with public outreach, and preparing this Annual Report.

The Plan outlines how modifications, Minor Amendments, and Major Amendments can be made to the Plan. This Annual Report summarizes Plan modifications that have been made in collaboration with the Wildlife Agencies that address revisions to restoration project design plans and sponsors, minor Preserve boundary adjustments, and approval of a new restoration project since Plan approval. No Minor or Major Amendments are proposed.

FHWA-HEP-21-013



## FHWA Eco-Logical Case Studies Series Example of Implementing Eco-Logical

A Novel Approach to Establish Programmatic Advance Mitigation for the M2 Program Transportation Projects

Eco-Logical is an approach designed to help transportation, resource, and regulatory agencies integrate their infrastructure development and conservation planning processes and arrive at a joint set of environmental priorities. It organizes current methods to address natural resource identification, avoidance, minimization, and compensation into a systematic, nine-step process that starts at the beginning of the transportation planning process and concludes with establishing programmatic approaches to recurring natural resource issues that are implemented at the project level. This is one case study in a series that highlights how transportation agencies around the country are implementing the nine steps of Eco-Logical.

#### **Summary**

The Orange County Transportation Authority (OCTA) engaged state and federal permitting agencies in an innovative approach akin to Eco-Logical to develop mechanisms allowing for advance compensatory mitigation for projects included in the OCTA M2 Highway/Freeway Program (M2 Program). The project-specific Natural Community Conservation Plan (NCCP)/Habitat Conservation Plan (HCP) (Conservation Plan), Section 404 Clean Water Act (CWA) letter of permission (LOP) Procedures, and Section 401 CWA assurance letter address permitting and mitigation needs for the M2 Program of projects. In turn, these mechanisms expedite the environmental review for individual M2 Program projects while improving environmental outcomes.



#### Key Elements

To provide advance compensatory mitigation and expedite the environmental review process, agencies partnered to:

- <u>Prioritize sensitive habitats and species in Southern California</u> by developing a suite of mitigation planning resources including the M2 Conservation Plan and Preserve-specific Resource Management Plans (RMPs) resulting in a comprehensive Environmental Mitigation Program (EMP).
- <u>Develop a programmatic approach</u> for the review of Section 404 CWA permit applications and identification of appropriate and adequate compensatory mitigation for unavoidable losses of waters of the U.S. (WOTUS) resulting from M2 Program construction activities through **Section 404 LOP Procedures** established by the U.S. Army Corps of Engineers Los Angeles District (referred to throughout as USACE).
- Expedite the Section 401 water quality certification review process for waters impacted by M2 Program projects through an assurance letter from the State Water Resources Control Board (SWRCB).
- Accelerate USACE's development of the Section 404 LOP Procedures and review of subsequent Section 404 CWA
   LOP applications for M2 Program projects through the development and implementation of a Section 214 Water
   Resources Development Act (WRDA) Funding Agreement between USACE and OCTA.

#### **Benefits**

The Conservation Plan, Section 404 LOP Procedures, and Section 401 assurance letter have **improved or will improve** the efficiency of project coordination and approval for 13 transportation projects under the M2 Program, currently funded through 2041 with dedicated funding. They allow for advance compensatory mitigation and expedite permit decision making and project delivery for the suite of transportation projects defined in the M2 Program. The Conservation Plan and Section 404 LOP Procedures have **reduced the permitting process time from several months** to within 30 days of receiving documentation a project is consistent with the Conservation Plan, and within 45 days from receipt of a complete LOP application, respectively. In addition, the Conservation Plan established seven Preserves totaling over 1,300 acres of preserved land, and additionally restored over 350 acres of habitat throughout Orange County, affording managed recreational opportunities as well as safeguarding natural resources.

## The Challenge

As the champion behind the M2 Program, OCTA sought to accelerate the permitting process and efficiently deliver transportation projects through the M2 Program. The M2 Program addresses long-term transportation needs in Orange County by planning and funding a suite of 13 transportation projects that include freeway and local interchange improvements over 30 years through a sales tax initiative (see Figure 1). OCTA's challenge was to develop an innovative approach that embraced environmental stewardship, collaborated with partners, and acted in the public's interest.

Mitigation approach: Rather than mitigate impacts on a project-by-project basis, OCTA sought an approach to develop program-level mitigation that would help expedite project delivery and establish a mitigation strategy for the life of the program.

Interagency coordination: OCTA needed to address the array of permitting and consultation challenges that would accompany the suite of planned transportation projects. OCTA also needed to find a solution acceptable to several State and Federal agencies, including the California Department of Transportation (Caltrans), USACE, SWRCB, the U.S. Fish and Wildlife Service (USFWS), and the California Department of Fish and Wildlife (CDFW).

Funding: By engaging Orange County citizens, OCTA has secured dedicated sales tax revenues through a referendum overwhelmingly approved by voters in 2006 to fund the M2 Program projects, with a portion of the funds dedicated to environmental mitigation (see the call-out box for more details).



Figure 1: Map showing the locations of the 13 planned M2 Program transportation projects in Orange County, labeled A-M.

Image: OCTA

#### Main Challenges

The main challenges for this effort included:

 Ensuring protection of threatened and endangered species and sensitive habitats.
 OCTA, in collaboration with the regulatory and resource agencies, sought to develop a solution for compensatory mitigation for unavoidable impacts to wildlife and WOTUS resources associated with constructing the M2 Program projects.

#### **M2 Program Funding and Public Support**

#### Sales Tax Funding Mechanism

In a bid to improve local transportation infrastructure, Orange County residents first approved Measure M instituting a half-cent sales tax increase to help fund a 20-year package of transportation improvement projects in 1990. The Renewed Measure M (M2, later rebranded OC Go) Freeway Program was approved in 2006 by 70 percent of voters, providing a 30-year extension of the tax, continuing the commitment to transportation improvements in the County. The M2 Program allocates 43 percent of anticipated revenues to a suite of freeway projects, with a subset (5 percent) dedicated to comprehensive environmental mitigation.

#### **High Level of Public Support**

The M2 tax measure required a two-thirds supermajority to pass, underscoring the importance of garnering support from environmentally motivated voters and organizations, who are often ambivalent or resistant to transportation infrastructure improvements. The commitment to comprehensive programmatic mitigation was instrumental in not only attracting the active support of more than 30 environmental organizations and the voters they represent, but also encouraging ongoing cooperation and collaboration in implementing the projects and associated mitigation program.

#### Creating viable and efficient permitting solutions to satisfy multiple agency requirements for an entire project portfolio.

To account for existing and future transportation challenges for Orange County residents, OCTA identified 13 projects for the M2 Program over a 30-year horizon. This suite of projects may be subject to multiple Federal permitting authorities, including Sections 401 and 404 of the CWA, Section 14 of the Rivers and Harbors Act (33 USC 408, "Section 408"), and Sections 7 and 10 of the Endangered Species Act (ESA). Projects are also subject to State-level permitting for impacts to species protected by the California **Endangered Species Act through the Natural** Community Conservation Planning Act (NCCPA) Section 2835 or for impacts to streams or lakes that could adversely affect any fish or wildlife resource. Traditional permitting processes involve reviewing compensatory mitigation solutions on a project-by-project basis. These types of projects often require overlapping permits from multiple agencies, leading to cumbersome and sometimes conflicting mitigation guidance. OCTA and Caltrans needed a programmatic mitigation solution for proposed projects that require compensatory mitigation.

#### The Eco-Logical Approach

Eco-Logical's nine steps organize how agencies can partner and integrate plans to identify environmental priority areas and ecological considerations in project planning and delivery. Agencies can apply the steps in order or independently of each other.

The nine steps include:

- Step 1: Build and strengthen collaborative partnerships and vision
- Step 2: Characterize resource status and integrate natural environment plans
- Step 3: Create a Regional Ecosystem Framework (REF)
- Step 4: Assess effects on conservation objectives
- Step 5: Establish and prioritize ecological actions
- Step 6: Develop a crediting system
- Step 7: Develop programmatic consultation, biological opinion, or permit
- Step 8: Implement agreements, adaptive management, and project delivery
- Step 9: Update REF and plan

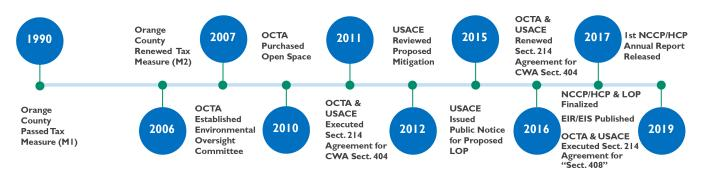
## Implementing Eco-Logical

The interagency collaboration involved to develop the various mechanisms aiding in effectively and efficiently implementing the M2 Program projects align closely with many steps of the Eco-Logical approach. This case study walks through the Eco-Logical framework and details how elements of these efforts align with each of the steps of the Eco-

Logical approach. Figure 2 provides a timeline of key milestones.

#### Step 1 (Collaborate):

In October 2007, OCTA established the Environmental Oversight Committee (EOC) to



*Figure 2:* Timeline for process to develop the programmatic advance mitigation approaches for M2 Program transportation projects.

Image: FHWA/U.S. DOT Volpe Center

evaluate and make recommendations on the allocation of collected environmental freeway mitigation funds related to resource protection and regulatory requirements. The EOC is comprised of twelve members representing the agencies involved in the Conservation Plan and Section 404 LOP Procedures, environmental stakeholders, and public members, along with two members from the OCTA Board of Directors. Committee members serve a three-year term with no term limits and meet regularly.

The M2 Program dedicated 43 percent of the anticipated sales tax revenue to the freeway projects, 5 percent of which is dedicated to comprehensive environmental mitigation through the Environmental Mitigation Program (EMP). The EMP offers comprehensive, rather than piecemeal, mitigation to provide higher-value environmental benefits such as habitat protection, wildlife corridors, and resource preservation, which facilitates accelerated project approvals for the M2 Program as a whole.

As OCTA considered potential compensatory mitigation for potential unavoidable WOTUS impacts associated with constructing the M2 Program projects, it coordinated with SWRCB and USACE to address these impacts and potential mitigation options programmatically, with the goal of further expediting the project permitting process.

Coordination for wildlife resources: Initially the mitigation funds were focused to help offset impacts to wildlife resources. OCTA, USFWS, CDFW, and Caltrans (as a special participating agency rather than a signatory agency) collaborated to develop the M2 Program Conservation Plan focused on species conservation for federally and State-listed threatened, endangered, and candidate species (see more details in Step 3). Due to the nature of the resources and permitting requirements, OCTA's coordination with the two wildlife agencies, USFWS and CDFW, was relatively straightforward.

"[Developing the Section 404 LOP Procedures] really was an opportunity to come together and make sure that everybody's mandated requirements were addressed in a comprehensive, forward-thinking manner."

- USACE

#### **Building Partnerships**

The following partner agencies collaborated closely to establish programmatic advance mitigation for the M2 Program:

- Orange County Transportation Authority
- U.S. Army Corps of Engineers Los Angeles District
- U.S. Fish and Wildlife Service
- California Department of Fish and Wildlife
- California Department of Transportation
- State Water Resources Control Board

Coordination for aquatic resources: OCTA concurrently engaged USACE and the SWRCB to develop a parallel programmatic water resources permitting process to further accelerate M2 Program project delivery. Relative to the process for developing the wildlife mitigation plans, coordination on compensatory mitigation and permitting for potential impacts to aquatic resources was more complex. At the time, USACE Los Angeles District lacked an established procedure to programmatically address compensatory mitigation for a suite of planned construction projects impacting WOTUS such as those proposed under the M2 Program other than to establish a mitigation bank or In-Lieu Fee (ILF) Program. Many of these projects did not yet have defined impacts by aquatic resource type, size, and location, so USACE questioned how it could address Section 404 permitting requirements. Even with OCTA's restoration and compensatory mitigation commitments known, USACE may only approve compensatory mitigation at the end of its evaluation process, after determining proposed WOTUS impacts have been avoided and minimized to the maximum extent practicable.

After discussing several programmatic mitigation options allowed under USACE's 2008 Compensatory Mitigation Rule, OCTA made the case that advance permittee-responsible mitigation (PRM) (see more details in Step 6) authorized under LOP procedures would best address its mitigation needs for planned aquatic resource impacts associated with constructing the M2 projects, and would also honor the sales tax commitments made through the M2 Program (see the sidebar on next page for more detail on why the Section 404 LOP Procedures

mechanism was selected). While LOP procedures are not unusual for USACE, incorporating advance PRM into LOP procedures is a novel strategy.

Having the Conservation Plan already in place was an asset for discussions between OCTA and USACE and helped alleviate many of USACE's concerns about developing the Section 404 LOP Procedures. The Conservation Plan demonstrated that using conservative estimates for impacts could minimize risk while providing enhanced outcomes. However, engaging the USACE earlier, while the M2 tax measure was being developed, might have facilitated earlier agreement on a programmatic process for impacts to WOTUS.

To further facilitate the permitting process, OCTA identified which projects might be subject to Section 408 and engaged in additional collaborative efforts with the Engineering Division at USACE, which issue Section 408 permission decisions (Civil Works Program). Additionally, the USACE Los Angeles District developed and executed funding agreements with OCTA under Section 214 of the WRDA of 2000, as amended ("Section 214 agreement"), to help expedite permit application evaluations for OCTA's projects requiring permit decisions under Section 404 of the CWA and "Section 408". The Section 214 agreements provide funding for dedicated USACE

staff to work on the development of the Section 404 LOP Procedures, and continues funding dedicated permit reviewers at USACE to expedite the review of OCTA's priority permit applications. The original funding agreement for Section 404 of the CWA was executed in January 2011, and renewed in October 2016. A second agreement for "Section 408" was executed in March 2017.

#### **Step 2 (Characterize Resources):**

Projects in the M2 Program were expected to impact a variety of State and federally protected species and critical habitat, as well as WOTUS. By analyzing the overlapping impacts to several species, aquatic resources, and habitats, and considering other ecological concerns, OCTA established watershedlevel mitigation priorities. Resources were characterized by natural community type and predicted species habitat. Generally, project footprints were compared to known natural community data and predicted species habitat models—using regional level habitat mapping for existing site conditions and county vegetation mapping coupled with known sensitive species (see Figure 3) occurrence data—to determine the amount of impact the projects would have. The Conservation Plan also identified key habitat linkage areas, using the County as the Planning Area. To

#### Selecting the LOP Procedures Mechanism

#### What are LOPs?

LOPs are a streamlined form of an individual permit. They are defined as "a type of permit issued through an abbreviated processing procedure which includes coordination with Federal and state fish and wildlife agencies, as required by the Fish and Wildlife Coordination Act, and a public interest evaluation, but without the publishing of an individual public notice" (33 CFR 325.2(e)(1)).

Activities authorized under an LOP neither require an individual public notice nor an environmental analysis under the National Environmental Policy Act (NEPA). Through its NEPA implementing regulations, USACE has determined that all LOPs are categorically excluded under NEPA.

USACE Districts must first establish "LOP procedures" to issue a Section 404 LOP. Regulations at 33 CFR 325.2(e)(1)(ii) describe the process required to establish Section 404 LOP procedures, which includes a public notice and programmatic NEPA Environmental Assessment (EA).

#### Why was an LOP selected?

Comparing ILF programs, mitigation banks, and advance PRM approved under the Section 404 LOP Procedures, OCTA ultimately decided the Section 404 LOP Procedures would be the most beneficial for addressing WOTUS impacts from the M2 Program transportation projects because it:

- Honored the sales tax commitments made through the M2 Program to provide comprehensive environmental mitigation for the M2 Program projects.
- Provided a programmatic mechanism for approving compensatory mitigation in advance of the planned M2 project impacts to WOTUS.
- Would remain valid and an available mechanism to support the remaining 20-year timeframe of the M2 Program projects.
- Provided a mechanism to approve compensatory mitigation for watersheds requiring in-watershed mitigation that was previously unattainable due to a lack of mitigation banks or ILF credits available for use.









Figure 3: OCTA's managed preserves provide habitat for 13 sensitive "covered species" under the Conservation Plan, such as the cactus wren, San Diego horned lizard, bobcat, and the intermediate Mariposa lily (listed from Left to Right).

Images: OCTA

address aquatic resource permitting needs, a Preliminary Jurisdictional Determination with a geographic delineation of non-wetland and WOTUS within the OCTA M2 Program area was completed in 2011; the boundaries for the delineation were developed using the planned project alignments as well as a buffer area.

The OCTA in coordination with USFWS prepared an environmental impact report (EIR)/environmental impact statement (EIS) under the California Environmental Quality Act (CEQA) and NEPA, respectively, for the M2 Program Conservation Plan in November 2016. The EIR/EIS was published in the Federal Register on March 31, 2017.

The EIR/EIS extensively referenced an existing Long Range Transportation Plan Programmatic EIR from 2006 addressing the infrastructure improvement projects. Each individual M2 Program project will also have a project-specific NEPA/CEQA analysis completed by OCTA and approved by Caltrans; the EIR/EIS provides supporting information for these future documents, particularly with respect to impacts to biological resources.

The USFWS was the Lead Agency for the NEPA action required for the Conservation Plan. OCTA was the Lead Agency under CEQA and was the permittee under the NCCP and HCP. CDFW was the Lead Agency under the NCCP. Caltrans was a special participating agency, as the owner/operator of the state highway system for which the improvements were being made. The EIR/EIS process happened in parallel with the development, finalization, and USFWS and CDFW approval of the Conservation Plan. These actions allowed Caltrans to utilize the mitigation provided by OCTA through the certificate of inclusion process. As part of its decision-making process for the issuance of the Section 404 LOP

Procedures, USACE prepared a programmatic NEPA EA that incorporated information from the EIR/EIS by reference.

The permits issued by the wildlife agencies address a defined set of species listed as threatened or endangered, or those that may become listed during the permit term, that may be impacted by covered activities, and that would benefit from Conservation Plan-related conservation and management.

The USACE participated in the EOC's mitigation site evaluation and approval process during the development of the LOP procedures to ensure that the mitigation plans included appropriate compensatory mitigation for unavoidable permanent impacts to WOTUS associated with constructing the M2 projects. USACE was the lead agency under NEPA, Section 7 of the ESA, and Section 106 of the National Historic Preservation Act for mitigation site activities that required Section 404 authorization.

#### Step 3 (Create a REF):

To offset anticipated direct and indirect impacts that the M2 Program projects might have to sensitive species and habitats, OCTA worked with its partner agencies to develop multiple ecosystem-level plans. The various plans and programs developed include:

The M2 Program Natural Community
Conservation Plan (NCCP)/Habitat Conservation
Plan (HCP) (Conservation Plan), finalized in
spring 2017, protect and enhance ecological
diversity and function, and strengthen and
enhance the integrity and connectivity of the
existing protected lands in Orange County. The
Conservation Plan addresses permitting
requirements for impacts to federally and Statelisted threatened and endangered species and

species that may become listed during the permit term, and develop avoidance and minimization measures to offset anticipated direct and indirect impacts from the M2 Program projects. The Conservation Plan designated funding to purchase land to be permanently preserved as open space by establishing seven Preserves and fund restoration projects to address the biological mitigation required relative to the M2 Program projects. OCTA collaborated with CDFW and USFWS during development of the Conservation Plan to ensure it met the requirements of the NCCPA and ESA, respectively. The RMPs are requirements of the Conservation Plan that ensure resources are conserved or maintained in perpetuity.

 Resource Management Plans (RMPs), developed in 2015 and finalized in late 2018, guide the management and monitoring of each of the seven Preserves, and ensure the ongoing protection, preservation, and management of the natural resources found within each preserve (see Figure 4).

To offset losses of aquatic resources that were expected under the M2 Program projects, the USACE required mitigation plans associated with either a USACE-approved Habitat Mitigation and Monitoring Plan (HMMP), or—for preservation-only sites—a USACE-approved Long-Term Resource Management Plan (LTRMP). OCTA proposed three specific PRM sites that were selected in accordance with a USACE-approved HMMP or LTRMP and approved as



Figure 5: Interstate 5 Avenida Pico to San Juan Creek Road freeway project was completed in 2018 as part of the M2 Program.

Image: OCTA



Figure 4: Sample map of the Plan Area used to overlay OCTA Preserves (in red) and funded restoration projects (in yellow) alongside other public space in the county. Image: OCTA

compensatory mitigation by USACE in the special conditions of the established LOP Procedures. As such, these sites provide compensatory mitigation for the construction of M2 Program projects with unavoidable permanent impacts to WOTUS that are authorized using the Section 404 LOP Procedures. All three PRM sites are located within the Preserves and/or restoration projects established through the Conservation Plan. Two of these PRM sites propose compensatory mitigation through enhancement and rehabilitation projects, and one proposes mitigation through preservation. The PRM approach is further described in Step 6. Figure 5 shows a completed M2 Program project.

Linking the mitigation sites used to address WOTUS impacts with the Conservation Plan's biological mitigation sites in this way allows for landscapescale mitigation addressing all impacted ecological resources. As the Conservation Plan was being developed, the USACE participated in the EOC and mitigation site evaluation process in tandem. This coordination helped ensure the enhancement, restoration, and preservation of aquatic resources alongside the upland habitat. It also resulted in a more comprehensive mitigation approach along riparian corridors, rather than traditional piecemeal mitigation.

In November 2010, the EMP allocated \$42 million to purchase open space in Orange County and fund

habitat restoration projects to offset the environmental impacts of M2 Program projects. At OCTA's request, in August 2012, USACE provided a letter stating its preliminary determination that the proposed mitigation generally represented the type and location of compensatory mitigation that may be acceptable to offset potential unavoidable permanent impacts to WOTUS. In January 2018, shortly after USACE issued the Section 404 LOP Procedures, the SWRCB provided an assurance letter recognizing the USACE permitting strategy and concurring that the proposed mitigation and compensation ratios were consistent with the mitigation requirements for state waters impacted by the projects under the California Water Board water quality plans and policies. An actual certification was not issued, but the assurance letter has streamlined the process with the SWRCB.

#### Step 4 (Assess Effects):

OCTA worked with the regulatory and resource agencies to ensure that analyses for the programmed projects occurred within an appropriate footprint and were adequate to address the potential impacts of the projects.

Assessing impacts to wildlife resources: Since the footprint and impacts had the potential to vary significantly between projects, USFWS used conservative estimates of anticipated direct impacts

#### **Priority Conservation Areas (PCAs)**

Based on the evaluation of conservation opportunities throughout the Plan Area, PCAs were identified as part of the open space acquisition process. They include candidate parcels and properties that could be managed as preserved open space for mitigation purposes. A standardized criteria and prioritization process was developed to facilitate property evaluation and assessment.

Properties for acquisition and restoration/preservation were selected based on the criteria listed below:

- Contain habitats impacted by the freeway projects.
- Contain habitat for covered species.
- Enhance natural lands connectivity, including significant wildlife corridors.
- Has potential to mitigate covered activities.
- Adjacent to or in close proximity to already conserved lands.

based on early project designs provided by OCTA, including a 300-foot-wide buffer around the existing roadways to ensure all effects of potential impacts were addressed in its analyses and mitigation requirements.

The allowable amount of take associated with the M2 Program projects was quantified by overlaying the direct and indirect effect footprints on natural communities, predicted species habitat, species occurrences data, and designated critical habitat. Because the take analysis is based on regional-level habitat mapping and the tracking of impacts is completed using project-specific field survey information, OCTA, in coordination with USFWS and CDFW, adjusted the amount of allowable take for each individual habitat types to account for the precision and accuracy of the regional-level habitat mapping data.

These analyses leveraged existing information from previous large-scale conservation planning efforts to map resources, limiting the need for new mapping and survey efforts. Project-specific surveys will be conducted as needed to ensure that impacts are consistent with those anticipated in the M2 Program Conservation Plan. The M2 Program Conservation Plan also includes a requirement that projects cannot impede wildlife connectivity and that any structural solutions necessary to mitigate impacts to wildlife connectivity will be part of the construction cost for the individual projects. For more information, see Chapter 4 of the Conservation Plan.

Assessing impacts to aquatic resources: OCTA led the efforts with USACE and Caltrans to determine the footprints used to identify aquatic resources and potential impacts, conduct a formal aquatic resource delineation to identify all aquatic resources within the footprints, analyze and assess the potential impacts from construction of the M2 Program projects at a watershed scale (a reasonable worstcase analysis), and prioritize compensatory mitigation. Project footprints varied based on the level of completed planning. Some projects were further along in the development process with defined project footprints and some had not yet begun the planning process. The OCTA Transportation Investment Plan project descriptions were used for projects that had not begun the planning process. Project impacts were estimated based on planning documents or by establishing a conservative buffer based upon input from both

OCTA and Caltrans project engineers. USACE used OCTA's aquatic resource delineation to issue a preliminary jursdictional determination, which assumes all aquatic resources within a given area are jurisdictional. Through coordination with the USACE and as part of the Section 404 LOP Procedures application requirements, OCTA demonstrated all projects processed through these LOP Procedures would avoid and minimize impacts to WOTUS to the maximum extent practicable.

#### **Step 5 (Prioritize Actions):**

The M2 Program mitigation project selection occurred within OCTA with formal input from the resource agencies as part of the EOC. OCTA and a subset of the EOC—including USFWS, USACE, CDFW and Caltrans—developed criteria to evaluate and prioritize property acquisition and restoration projects, taking into account biological questions related to habitat, species, vegetative communities, and contiguity of riparian areas and watershed location, along with non-biological factors such as land cost valuation and property acquisition. The project review and selection process was as follows:

- OCTA issued a request for proposal to solicit proposals for mitigation projects, including sites on available open space lands as well as restoration projects on other lands.
- OCTA EMP staff, along with representatives from the wildlife agencies, Caltrans, and USACE, reviewed the mitigation proposals based on the developed criteria and ranking system. The group first ensured the proposal covered the necessary mitigation for the freeway project and then looked at other factors such as contiguity to other protected lands, threat of development, and quality of habitat. See the call-out box for more information.
- After the EOC reviewed and endorsed, the proposals were sent to the OCTA Regional Planning and Highways Committee for approval.
- After the OCTA Regional Planning and Highways Committee reviewed and approved the proposals, the OCTA Board of Directors considered the proposals for final approval.

*USFWS project prioritization*: The USFWS balances working to meet regulatory timeframes and working with applicants on their priorities, with a focus on

projects that will provide substantial conservation benefits. Caltrans provides a funded position with USFWS to have staff work exclusively on Caltrans priority projects.

USACE project prioritization: Under the USACE's traditional business practices, permit applications are reviewed on a first come, first served basis. However, OCTA and USACE's Section 214 funding agreement allows OCTA to fund the work of a dedicated reviewer at USACE that can expedite the review of OCTA's priority permit applications and related efforts.



Figure 6: Potential for M2 Freeway projects to impact WOTUS spurred collaboration between management and regulatory agencies to develop the Section 404 LOP Procedures.

Image: USACE

#### **Step 6 (Use a Crediting System):**

To implement Section 404 CWA compensatory mitigation for OCTA project impacts to WOTUS (see Figure 6), the established LOP Procedures utilize an advance PRM approach. PRM is defined as "an aquatic resource restoration, establishment, enhancement, and/or preservation activity undertaken by the permittee to provide compensatory mitigation for which the permittee retains full responsibility" (33 CFR 332.2). In contrast to a mitigation bank or ILF programs, PRM does not require an applicant to have mitigation credits available at the time a permit is issued. Although no formal credits are associated with the PRM sites, OCTA was required to provide final mitigation plans for USACE approval, which were presented in the form of the HMMPs and LTRMP. USACE's issued Section 404 LOP Procedures

incorporate these final mitigation plans for three specific PRM sites. The LOP Procedures also include an estimate of permanent WOTUS impacts for each of the planned M2 Program projects, approved mitigation ratios, and estimated compensatory mitigation amounts from the three PRM sites for each of the M2 Program projects. Under the approved LOP Procedures, OCTA and Caltrans can propose compensatory mitigation for M2 Program project unavoidable WOTUS impacts using the three approved PRM sites, in accordance with the PRM sites' USACE-approved final HMMPs or LTRMP.

Similarly, OCTA worked with the USFWS and CDFW to develop a standardized approach for crediting conservation efforts for sensitive, threatened, and endangered species based on the acres of suitable habitat conserved or restored for each species.

By looking at the required wildlife and aquatic resource mitigation comprehensively, OCTA was able to develop a funding and conservation protection strategy that focuses on large sites with a multitude of resources rather than multiple piecemeal sites. The comprehensive mitigation approach also allows OCTA to concentrate staffing, consulting, and/or attorney resources on larger mitigation sites that would satisfy the requirements for multiple projects/agencies.

## Steps 7 (Develop Agreements) and 8 (Implementation): Conservation Plan and LOP

More recent activities by the group of partner agencies have aligned particularly closely with Steps 7 and 8 of Eco-Logical.

## Natural Community Conservation Plan (NCCP)/Habitat Conservation Plan (HCP):

The USFWS and CDFW, in collaboration with OCTA, developed the Conservation Plan to address Section 10 of the ESA and Sections 2800-2835 of the State Fish and Game Code for impacts to wildlife resources, and establish the necessary avoidance and minimization measures to offset anticipated direct and indirect impacts from the M2 Program transportation projects. They developed the framework to establish the seven Preserves, fund restoration projects to address the biological mitigation required related to the M2 Program projects, and ensure that resources are conserved or maintained in perpetuity. Additionally, as part of the Section 404 LOP Procedures, the three PRM sites that allow for compensatory mitigation for

permanent impacts to WOTUS associated with constructing the M2 Program projects are either located within publicly owned lands under protection and management by Orange County or are within an OCTA Conservation Plan Preserve.

The Annual Report, shown in Figure 7, is a requirement of the Conservation Plan, and focuses on OCTA's obligations and commitments for wildlife resources. It does not address impacts to WOTUS. OCTA is responsible for producing the Annual Report and it is posted on the OCTA EMP website.





Figure 7: The 2019 Annual Report. Image: OCTA

#### Implementing the Conservation Plan:

The Conservation Plan established a programmatic approach for the review of projects and identification of appropriate and adequate compensation for impacts to species listed pursuant to the State and Federal ESA. It issues up-front permits pursuant to Section 10 of the Federal ESA and NCCPA that address all impacts to State and federally threatened and endangered species from M2 Program projects. The review of individual projects permitted under the Conservation Plan is completed within 30 days of receiving documentation that a project is consistent with the plan, as opposed to between 60 and 135 days for activities that require project-specific consultation under the Federal ESA.

Through the considerations of the Conservation Plan and agency collaboration, the EMP has allocated \$42 million to purchase over 1,300 acres to establish the seven Preserves, and funded 12 restoration projects throughout Orange County, allocating another \$10 million to restore over 350 acres of open space land for both the Section 404 LOP Procedures PRM sites as well as the wildlife resource mitigation sites. These efforts have helped clean up local waterways and have successfully ensured the protection of 13 sensitive species in their native habitats. Figure 8 shows one of the seven Preserves established through the M2 Program.

The RMPs are to be reviewed every five years and updated as necessary to continually address



Figure 8: OCTA's Environmental Mitigation
Program has allowed for the purchase 1,300 acres
to preserve a variety of important habitats
Image: Courtesy of OCTA

potential modifications to the management activities of the Preserves in response to any changes in the Preserves' needs. Should any changes be necessary, the RMPs must receive approval from the USFWS and CDFW and will be available for public review.

The first two Annual Reports for the established Conservation Plan have been published following review and approval by USFWS and CDFW.

Together, they cover all activities up to December 31, 2019, including impacts associated with covered activities, status of OCTA Preserves and related activities, the progress on implementing OCTA-funded restoration projects, and additional Plan administration and public outreach activities.

#### Letter of Permission (LOP):

The USACE Los Angeles District's Regulatory Division, in collaboration with OCTA, developed and issued the project-specific CWA Section 404 LOP Procedures to address permitting and mitigation needs for the M2 Program projects. USACE issued a Special Public Notice for OCTA's M2 Program projects in April 2015, proposing the LOP procedures as an alternative regulatory mechanism to the typical evaluation of permit applications. A final public notice announcing the establishment of the final LOP procedures was issued in December 2017. The LOP procedures were established for 30 years, through December 2047.

*Implementing the LOP:* 

The Section 404 LOP Procedures were developed specifically for OCTA's M2 Program projects. To

obtain project-specific approval under Section 404, the LOP procedures require OCTA or Caltrans to submit a permit application to USACE that identifies the proposed WOTUS impacts of a given M2 Program project, all avoidance and minimization measures that have been incorporated into the project, and the compensatory mitigation required through use of one or more of the three-approved PRM sites. The LOP procedures includes spreadsheets that are used to calculate the amount of compensatory mitigation required based on the approved compensatory mitigation ratios. The spreadsheets also allow for tracking the amount of compensatory mitigation available at each of the three PRM sites based on the amount of the site that is meeting performance standards, and the amount of compensatory mitigation that has already been used to mitigate impacts from other projects. Excess or "rollover" compensatory mitigation may be used for projects that are in non-compliance or for projects in which impacts were underestimated at the planning level.

The Section 404 LOP Procedures reduce the uncertainty about the applicable USACE requirements for this set of projects during the life of the M2 Program. Regulatory requirements can and do change over time – for example, USACE Nationwide Permits (NWPs) are typically reevaluated and reissued every 5 years by USACE Headquarters through a rulemaking process, with the possibility for changes in the permit terms and conditions. The Section 404 LOP Procedures were tailored specifically to the types of projects OCTA was proposing, are valid through the lifespan of the M2 Program, and are not subject to these sorts of rulemaking changes.

An additional benefit of the established Section 404 LOP Procedures is that it approved compensatory mitigation in watersheds that did not have any mitigation bank or ILF credits available for use. The Section 404 LOP Procedures provide a streamlined approach for some of the M2 projects that occur within Special Area Management Plans (SAMPs) areas, within which the Los Angeles District has revoked the NWPs and only PRM is accepted.

The Section 404 LOP Procedures state that USACE will make a decision within 45 days of receipt of a complete project-specific LOP application, unless a Section 408 permission decision, Section 7 of the ESA consultation, or Section 106 of the National

Historic Preservation Act consultation is required. This is well below the USACE Regulatory Program's national goal of issuing decisions for applications requiring an individual permit within 120 days. As such, the integration of the Conservation Plan and Section 404 LOP Procedures further expedites environmental review and application processing.

## **Key Results & Outcomes**

Developing the Conservation Plan and Section 404 LOP Procedures were high priority activities for the agencies involved since these mechanisms would:

- Allow OCTA and Caltrans to accelerate delivery of a suite of vital transportation projects; and
- Provide substantial protection, conservation, and restoration benefits consistent with USACE, USFWS, and CDFW missions.

Figure 9 shows the various agency collaborative efforts key to the successful development of the Conservation Plan and Section 404 LOP Procedures.

The Conservation Plan and LOP procedures have shortened the expected permitting process for the M2 Program projects from several months to within 45 days, saving agencies staff time and money. The Conservation Plan establishes a programmatic approach for covered species and covered activities in the Plan Area, so USFWS and CDFW only need to confirm a project falls within the scope and constraints of the Conservation Plan to rely on the issued permits. If an individual project covered by the established Section 404 LOP Procedures includes a "may affect" determination for federally listed species or critical habitat not covered under the Conservation Plan, Caltrans, as assigned by FHWA under the NEPA Assignment Memorandum of Understanding, or USACE will initiate appropriate Section 7 consultation with the USFWS for the individual LOP project. As such, the Section 404 LOP Procedures and Conservation Plan can expedite environmental review and permitting processes, and reduce duplicative efforts. By engaging in agency collaborative efforts, estimating project impacts to WOTUS upfront, and establishing the PRM and Section 404 LOP Procedures, USACE is able to confirm if a project application's proposed regulated activities comply with the general conditions of the Section 404 LOP Procedures, and write an individual LOP to authorize that project's regulated impacts.

While difficult to assign a dollar value to expedited processes under the Conservation Plan and Section 404 LOP Procedures, this coordination provided a multitude of long-term benefits, including:

- Provided a programmatic approach that addresses projects up to 30 years into the future and expedites environmental review: The Section 404 LOP Procedures allow for a programmatic approach to authorizing advance PRM. This results in a consistent and efficient permit evaluation process for large-scale and potentially high-impact projects that often require compensatory mitigation in an area that is lacking in third-party mitigation options or within SAMPs restricted to PRM, and thus are often unable to capitalize on efficiencies built into USACE's existing NWP program. Also, as compared to the NWPs, which are typically reevaluated and reissued by USACE every five years, the Individual Permit that authorizes the Section 404 LOP Procedures has an expiration date of December 8, 2047, which make the Section 404 LOP Procedures an innovative regulatory mechanism to support the 30-year timeframe of the M2 Program projects. The Conservation Plan established a programmatic approach to satisfy consultation and permitting requirements pursuant to the Federal and State ESA for covered activities in the Plan Area.
- Established an advance mitigation framework that accelerates project-level approvals: The established Section 404 LOP Procedures and Conservation Plan helps guarantee that established mitigation requirements and sites developed in advance will be approved for offsetting impacts resulting from the M2 Program projects, including those under construction and planned to occur in the future.
- Established a coordinating body that dedicated time and resources for agency collaboration: Establishing the EOC and dedicating time to develop and complete the Conservation Plan and the Section 404 LOP Procedures built and enhanced interagency relationships and trust through increased communication and understanding of the various partners' missions and operations. These enriched relationships will likely foster future early coordination and collaboration amongst all agencies involved.

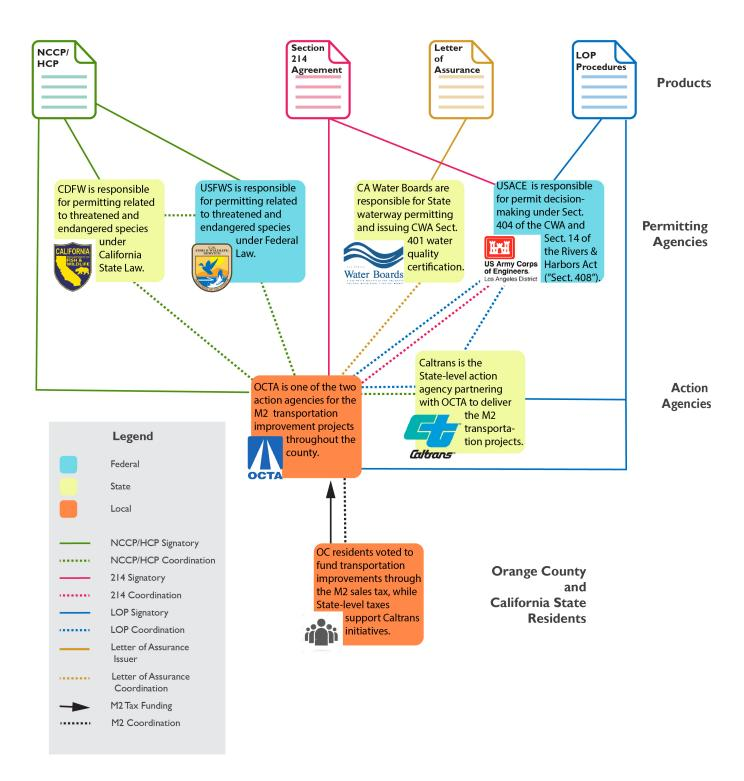


Figure 9: Collaborative efforts, agency coordination, and supporting milestones involved in the successful development and implementation of the Conservation Plan and Section 404 Letter of Permission (LOP) Procedures. Note that the USACE recently updated their procedures to not require an applicant signature on LOP Procedure documents. Image: FHWA/U.S. DOT Volpe Center

- Provided consistency and certainty that reduces project risk: Risks for the regulatory and resource agencies (USACE, USFWS, and CDFW) and applicant agencies (OCTA and Caltrans) are reduced through the standardized process and requirements established in the Section 404 LOP Procedures and Conservation Plan, which set clear expectations for the agencies involved. For example, terms and conditions have been set for the Section 404 LOP Procedures, so there is predictability and certainty regarding USACE's requirements for the regulated aspects of the M2 Program projects now and in the future.
- **Enhanced conservation measures that provide** improved environmental and community outcomes: Considering the likely impacts of the entirety of the M2 Program of projects upfront allows for a programmatic approach to impact identification and mitigation on a landscape level, resulting in improved species conservation and aquatic resource mitigation outcomes that would not be attainable through traditional project-byproject review processes. Implementing mitigation in advance of authorized impacts also provides an opportunity to reduce temporal loss between when project impacts occur and when functional gains are realized at a mitigation site; this, in turn, can result in less required mitigation and lower costs. The Conservation Plan and

- Section 404 LOP Procedures incorporate OCTA's comprehensive mitigation approach providing higher-value environmental benefits in tandem with an accelerated project approval process.
- Provided managed recreational opportunities for the public: The primary focus of the Preserves is addressing the needs of the biological resources, however recreation is offered as a cobenefit when feasible. Where aligned with the preservation goals, multiple Preserves established through the Conservation Plan provide opportunities for managed recreational activities. Since 2010, the EMP has held 56 Hike and Equestrian Ride Events, with over 1,070 total participants (see Figure 10).



Figure 10: Hiking and horseback riding are popular activities in the OCTA Preserves, established through the M2 Program mitigation efforts.

Image: Courtesy of OCTA

### Lessons Learned and Best Practices

There are a number of lessons learned and best practice takeaways from the development and implementation of the Conservation Plan and Section 404 LOP Procedures.

#### **Lessons Learned**

The major lesson learned through the development of the Conservation Plan and Section 404 LOP Procedures is to **engage all potential stakeholders in early coordination**. Early coordination ensures all involved agencies' constraints and requirements are considered early in the planning process, and reduces the potential for duplication of efforts. Engaging USACE and SWRCB early on during the development of the M2 tax measure would likely have facilitated establishing an agreed upon comprehensive mitigation process for impacts to WOTUS as part of the EMP.

#### **Best Practices**

There are several best practices that are integral to the successful development and implementation of the Conservation Plan and Section 404 LOP Procedures, summarized in the following table.

| <b>Best</b> | Practi | ce |
|-------------|--------|----|
|-------------|--------|----|

#### Benefit to the Conservation Plan & Section 404 LOP Procedures Development and Implementation

#### **General Application**

## Identify all impacted resources

Developing the Section 404 LOP Procedures to complement the Conservation Plan allowed OCTA to accelerate the M2 Program projects for both wildlife and WOTUS permitting requirements.

Agencies may be working to improve and find efficiencies in processes to satisfy certain resource or agency requirements, but projects could still be delayed by other requirements. Projects should consider impacts to all resources, permitting needs, and agency requirements.

## Dedicate staff and document efforts

The EMP provided dedicated, consistent staff with both biological and transportation perspectives to efforts for developing and implementing the Conservation Plan and Section 404 LOP Procedures. Establishing agreements such as the Section 214 WRDA funding agreement and similar arrangements between Caltrans and USFWS to fund a dedicated reviewer at the regulatory/resource agency expedited priority projects' approval. Documenting the Conservation Plan and Section 404 LOP Procedure development processes helped retain knowledge and improve agency relationships throughout the various stages of agency engagement.

Consistent staff dedicated to developing and implementing solutions is critical and helps with knowledge retention, improves understanding of the processes and goals, and assists with relationship-building for effective development and implementation. For programs with extensive permitting needs, a liaison agreement, or similar position can help expedite project delivery. Documenting the process development and detailing why decisions were made retains knowledge, maintains agency relationships, and serves as a training resource when new staff join the effort.

## Dedicate funding

The forward-thinking, strategic mitigation policies developed in the M2 measure dedicating tax dollars to comprehensive environmental mitigation allowed for the successful agency collaboration necessary to develop the Conservation Plan, Section 404 LOP Procedures, and mitigation sites. Providing dedicated funding allowed the M2 Program to take a proactive stance for project impacts.

Dedicated funding facilitates the development of programmatic solutions such as LOP procedures, and allows for proactive measures in avoiding and minimizing effects to impacted resources, and implementing mitigation where effects are unavoidable.

## Create partnerships

The development and success of the Section 404 LOP Procedures would not have been possible without the confidence and support from senior management at USACE, OCTA, and Caltrans.

Support from senior management, committed staff, successful problem-solving, and increased communication help establish and reaffirm stronger partnerships between all parties, and is essential to the successful development of innovative solutions.

#### Consider longterm benefits over short-term costs

The Section 404 LOP Procedures create an accelerated Section 404 permitting mechanism for projects requiring compensatory mitigation. The Conservation Plan creates a programmatic approach to satisfy consultation requirements for wildlife resources. These mechanisms were developed through an up-front investment of resources and effort, including early agency coordination, impact analyses, and mitigation determinations, which ultimately result in future savings of staff time and money, and improved environmental outcomes.

Developing proactive or programmatic procedures may initially be cumbersome for the agencies involved, but they provide long-term benefits that save future staff time and money for applicants and regulators, and provide improved environmental outcomes.

## Looking Ahead

There are a number of next steps for OCTA and stakeholders to continue these efforts and ensure the successful implementation of the M2 Program transportation projects and associated compensatory mitigation.

Continue regular interagency communication to maintain the enhanced agency relationships and allow for future collaboration: Developing the Conservation Plan and Section 404 LOP Procedures required extensive collaboration and engagement among the agencies that built lasting partnerships. These stakeholders aim to maintain positive relationships and interdisciplinary collaboration by continuing to work together and engage each other early in project planning processes and to continue successful project implementation and mitigation for the M2 Program and any new initiatives

Honor mitigation commitments, apply adaptive management strategies, and strive to improve preservation: OCTA and its partners will strive to uphold the mitigation commitments established through the Conservation Plan and Section 404 LOP Procedures, apply adaptive management strategies for continuous improvement, and continue to look for opportunities to expand preservation and conservation measures.

## **Monitor mitigation commitments and report progress annually to partners and the public:** OCTA will continue monitoring and reporting efforts

for the Annual Report, detailing OCTA's obligations and commitments for wildlife resources including the status of covered activities and the Preserves, and implementation of the restoration projects, Plan administration, and public outreach activities.

Perform long-term monitoring and management to conserve the Preserves in perpetuity: Based on requirements in the Conservation Plan, OCTA has completed baseline monitoring and established a schedule for monitoring its Preserves through 2040. OCTA is in the process of setting up an endowment that will fund the monitoring and management of its Preserves beyond the existing M2 funds that are currently allocated to preserve management.

Compensatory mitigation sites for WOTUS will be monitored and maintained to achieve the USACE-approved performance standards and success criteria. All sites will be managed in perpetuity per the approved LTRMPs, which include providing adequate site protection and endowments.

## Advancing and Implementing the Eco-Logical Approach

Through the Implementing Eco-Logical Program, the FHWA continues to advance the state of the practice and share noteworthy Eco-Logical practices, such as the efforts highlighted in this case study.

Eco-Logical is a landscape-scale approach for planning and developing infrastructure projects. Transportation agencies collaborate with partners and stakeholders during the planning process to understand transportation needs, identify and prioritize ecosystem and cultural resources, and discuss strategies to avoid or mitigate impacts in advance of project design.

To learn more about how to implement the Eco-Logical approach visit <u>FHWA's Environmental Review Toolkit</u>.

Using the Eco-Logical approach can:

- **Strengthen partnerships** by bringing together transportation, resource, and regulatory agencies, along with other partners;
- **Improve environmental outcomes** by incorporating and using natural resource and transportation data for infrastructure, conservation, and mitigation planning and decision-making and avoid critical environmental resources while meeting infrastructure objectives; and
- Accelerate project delivery by establishing joint priorities among agencies, developing agreed-upon
  mitigation strategies, and delivering timely permit decisions.

#### For More Information

#### Contacts

#### **Lesley Hill**

**Orange County Transportation** Authority (714) 560-5759 lhill@octa.net

#### Spencer MacNeil

**USACE Los Angeles District Regulatory Division** (805) 585-2152 spencer.d.macneil@usace.army.mil

#### **Jonathan Snyder**

U.S. Fish and Wildlife Service (760) 431-9440 jonathan d snyder@fws.gov

FHWA Resource Center (202) 740-2355

#### Sarah Wingert

(202) 761-0108

FHWA Office of Project Development and Environmental Review (202) 366-4074

david.williams@dot.gov

#### Mike Ruth

**David Williams** 

mike.ruth@dot.gov

**USACE** Headquarters sarah.e.wingert@usace.army.mil

#### Resources

- **Implementing Eco-Logical**
- **USACE/OCTA Section 214 agreement**
- **USACE Special Public Notice**
- **USACE Final Public Notice**
- **OCTA Conservation Plan**



#### Acknowledgements

The FHWA would like to thank the USACE, OCTA, USFWS, CDFW, and Caltrans for their assistance and review in developing this case study, and the U.S. DOT Volpe Center for drafting this case study.

#### **In-text hyperlinks:**

- Environmental Oversight Committee (EOC) (page 3): https://www.octa.net/About-OC-Go/OC-Go-Environmental-Programs/Environmental-Oversight-Committee/
- Environmental Mitigation Program (EMP) (page 4): http://www.octa.net/About-OC-Go/OC-Go-Environmental-Programs/Environmental-Mitigation-Program/
- 2008 Compensatory Mitigation Rule (page 4): https://www.usace.army.mil/Missions/Civil-Works/Regulatory-Program-and-Permits/mitig\_info/
- Environmental impact report (EIR)/environmental impact statement (EIS) (page 5): https://www.fws.gov/carlsbad/hcps/documents/OCTA M2 NC CP HCP EIREIS Final.pdf
- EIR/EIS was published in the Federal Register (page 5): https://www.federalregister.gov/documents/2017/03/31/2 017-06214/orange-county-transportation-authority-octam2-natural-community-conservation-planhabitat
- Natural Communities Conservation Plan (NCCP)/Habitat Conservation Plan (HCP) (page 6): https://www.octa.net/pdf/NCCP%20HCP%20FINAL.pdf
- Resource Management Plans (RMPs) (page 6): https://www.octa.net/About-OC-Go/OC-Go-Environmental-Programs/Preserve-Management/
- Conservation Plan (page 8): https://www.octa.net/pdf/NCCP%20HCP%20FINAL.pdf
- PRM (page 9): https://www.epa.gov/cwa-404/mechanisms- $\underline{providing\text{-}compensatory\text{-}mitigation\text{-}under\text{-}cwa\text{-}section\text{-}404}$

- OCTA EMP website (page 11): https://www.octa.net/About-OC-Go/OC-Go-Environmental-Programs/Preserve-Management/
- FHWA's Environmental Review Toolkit (page 16): https:/www.environment.fhwa.dot.gov/env initiatives/ecological.aspx

#### For More Information section hyperlinks:

- Implementing Eco-Logical: https://www.environment.fhwa.dot.gov/env initiatives/ecological.aspx
- USACE/OCTA Section 214 agreement: https://www.spl.usace.armv.mil/Portals/17/docs/regulatory /WRDA/OCTA MOA-Expires10312022.pdf?ver=2017-02-02-141507-830
- USACE Special Public Notice: https://www.spl.usace.army.mil/Portals/17/docs/publicnoti ces/SPL201300830 OCTA PN 20150401 final%20.pdf?ver=2 015-04-01-145442-187
- USACE Final Public Notice: https://www.spl.usace.armv.mil/Portals/17/Users/029/21/ 1821/SPL2012-00830-VCL OCTA LOP SPN.pdf?ver=2017-12-28-124818-487
- OCTA Conservation Plan: <a href="http://www.octa.net/About-OC-">http://www.octa.net/About-OC-</a> Go/OC-Go-Environmental-Programs/Preserve-Management/

## Appendix A: Accessible Version of Figure 9 Infographic

