



Fourth Supervisorial District Bikeways Strategy

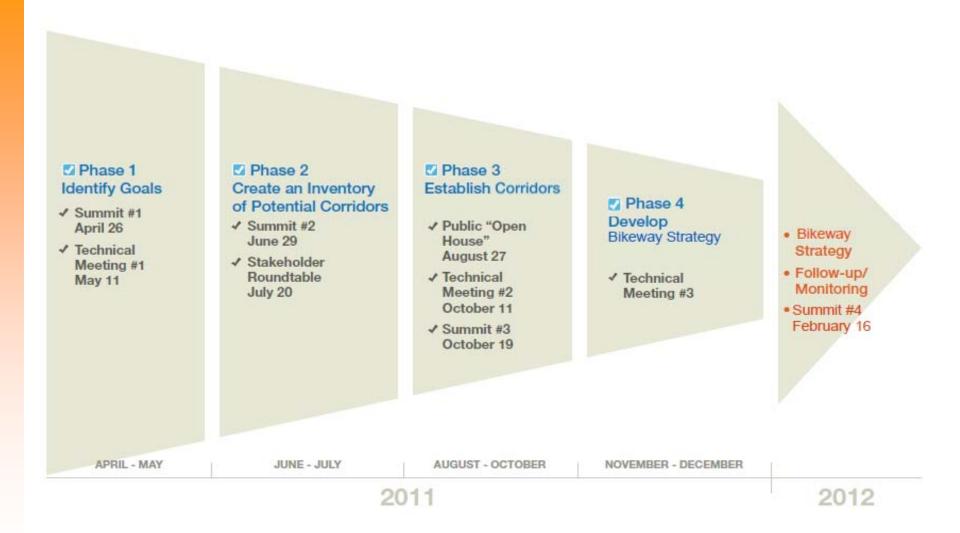




- Fourth District Collaborative (initiated in April 2011)
- Objectives:
 - Build consensus on regional bikeway corridors
 - Improve cross-jurisdictional connectivity
 - Foster inter-agency partnerships
 - Encourage bicycling
- District 4 includes Anaheim, Brea, Buena Park, Fullerton, La Habra, and Placentia.

Collaborative Planning Process





Regional Bikeway Corridors



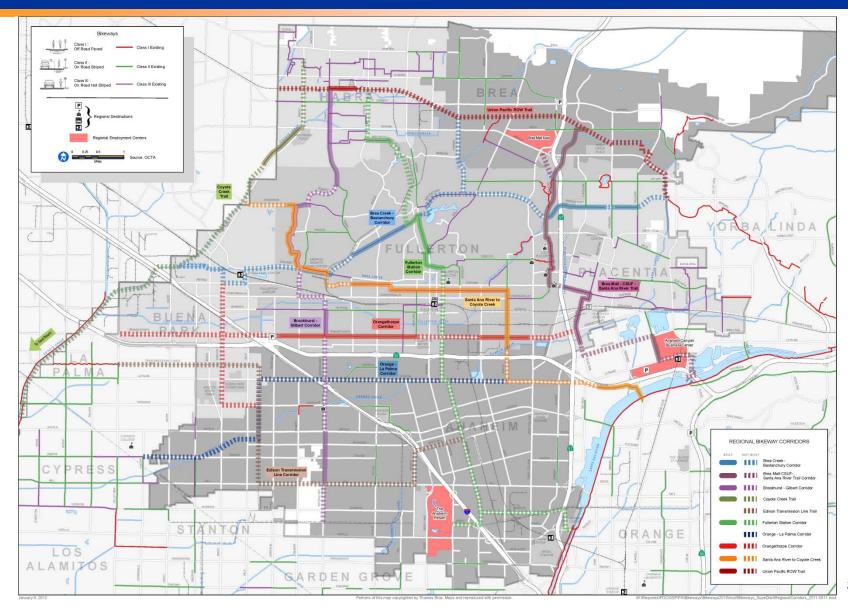
- Gap closures
- Connect major activity centers
 - Employment centers
 - Transit stations
 - Colleges and universities
- Serve beginners through advanced users





Regional Bikeway Corridors





5

Regional Bikeway Corridor Prioritization



Performance criteria

- Bikeway Priority Index Ranking
- Public input
- Bikeway linkages
- Ease of implementation
- Physical constraints
- Agency support
- Safety (collisions and traffic volume)







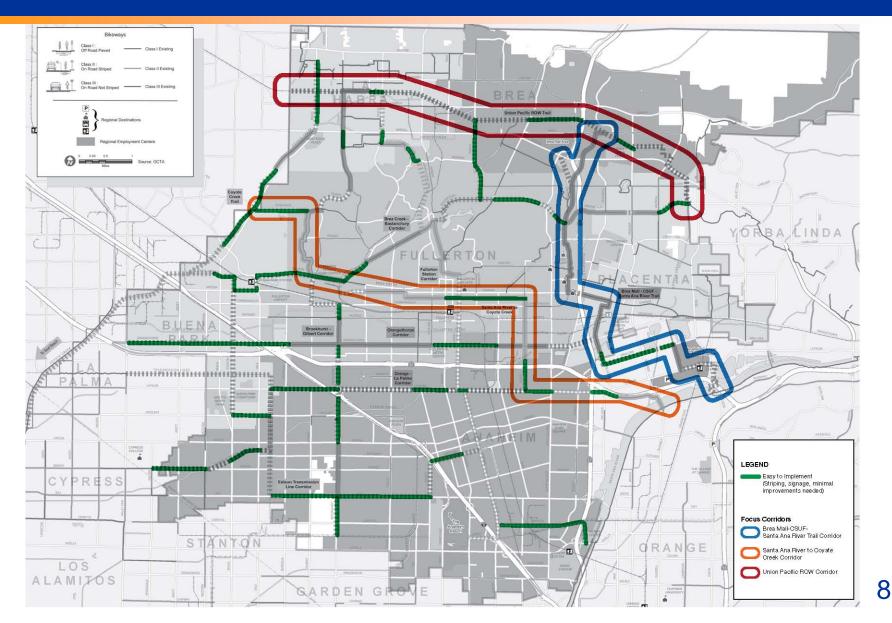
Tiers 1-4



	Tier	Corridor	Total Score	Length (miles)
	1	Brea Mall – CSUF – Santa Ana River (Brea, Fullerton, Placentia, Anaheim)	+21	9.9
		Santa Ana River to Coyote Creek Trail (Anaheim, Fullerton, Buena Park)	+20	11.3
		Union Pacific ROW (La Habra, Brea, Yorba Linda)	+20	8.8
	2	Brookhurst Street– Gilbert Avenue (La Habra, Fullerton, Anaheim)	+19	9.9
		Brea Creek – Bastanchury Road (Buena Park, Fullerton, Brea, Placentia)	+18	12.5
		Coyote Creek (La Habra, Fullerton, La Mirada, Buena Park)	+18	9.6
		Fullerton Station (La Habra, Fullerton, Anaheim)	+18	13.0
	3	Orangethorpe Avenue (Buena Park, Anaheim, Placentia)	+16	12.0
	4	Edison Transmission (Buena Park, Anaheim)	+14	9.6
		Orange – La Palma (Buena Park, Anaheim)	+13	8.2

Priority Projects







- 1. Implement potential easy-to-implement projects
- 2. Develop implementation plans for Tier 1 corridors
 - More-detailed implementation planning (block-by-block analysis, conceptual engineering, etc.)

Continue monitoring:

 Following implementation of Tier 1 corridors and potential easy-to-implement projects, continue collaborating on Tiers 2 - 4

Next Steps



- Expected funding opportunities
 - Bicycle Corridor Improvement Program (April 2012)
 - Safe Routes to School (March 2012)
 - Bicycle Transportation Account (April 2012)

Proceed with Orange County Bikeways Program

- Countywide approach for regional bikeways planning
 - Phase 1: Corridor planning
 - Phase 2: Implementation planning
- 4th District implementation plans (Summer 2012)



http://www.octa.net/fourthbike.aspx