

# OC Streetcar

Community Advisory Committee August 1, 2016



#### **OC Streetcar**

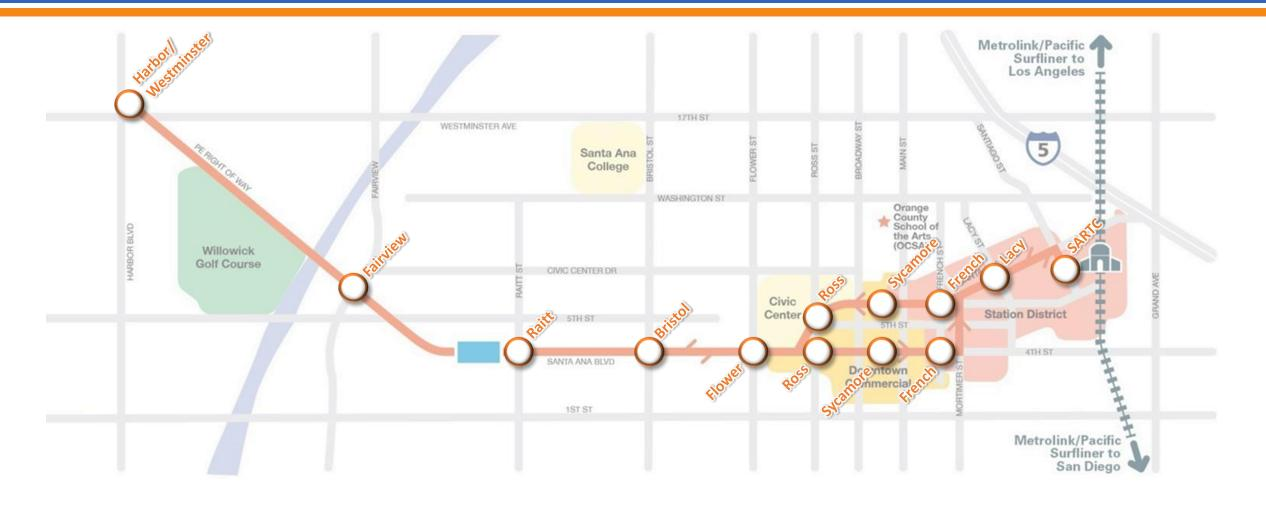


- A streetcar system that connects Santa Ana and Garden Grove
- 4.1 miles from the Santa Ana train station, through downtown Santa Ana, to Harbor/Westminster
- Connects Metrolink and Amtrak with the busy Harbor (43/543) and Westminster (60/560) bus routes
- It provides 10 station stops in each direction
- Runs in traffic lanes through Santa Ana to Raitt Street, then runs in the Pacific Electric right-of-way to Harbor

#### **Recent Activities**

- Updated cost estimate and Risk Assessment
- Selected a Construction Management Contractor PGH Wong Engineering
- Utility conflict identification and coordination with Cities
- 30 % design submittal
- Site visits to explore vehicle contract assignment opportunities
- Initiation of effort to develop aesthetic concepts for streetcar stops

# **Streetcar - Stops**



## **Modern Streetcar**

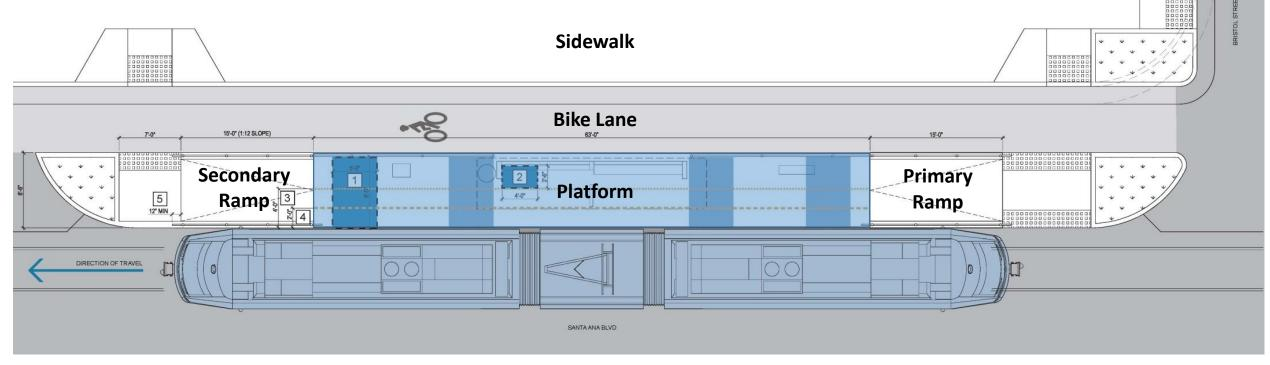


 Low-floor vehicles with fully-level boarding



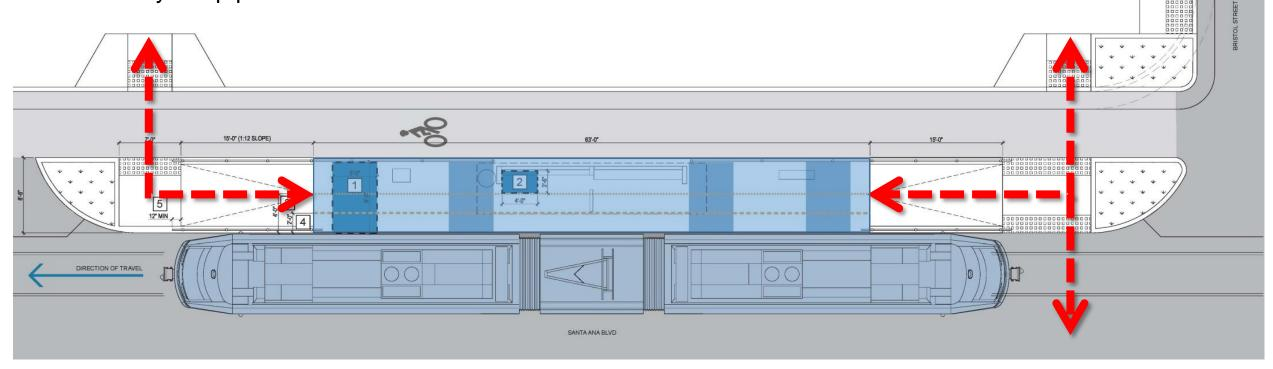
#### Access

- Curb ramps at corners
- Platform primary ramp connects to crosswalk
- Secondary ramp provided where feasible



# Access to the Stop


- Curb ramps at cornersPlatform ramp connects to crosswalk
- Secondary ramp provided where feasible



# Stop Design – Key Objectives









- Accessibility
- Safe/Secure/Maintainable
- Budget Conscious
- Develop System-wide Design Continuity
- Identifiable Branding
- Incorporate Community
  Influences "Personalization"
- Community/Stakeholder Consensus
- Optimal Functionality

## **Design Process**

#### **Phase One** (now – end of August 2016)

- Information Gathering
  - Stakeholder Meeting
  - Community Meetings #1 and Outreach

#### Phase Two – Design (September – December 2016)

- Follow-up Stakeholder Meetings
- Develop Concept(s)
- Refine Preferred Concept(s)
- Community Meetings #2 and Outreach
- City Council Presentations
- Complete Design Documentation

Phase Three – Final Outreach (January 2017)





# **Typical Streetcar Stop Elements**



Shelter from Rain / Wind



Seating

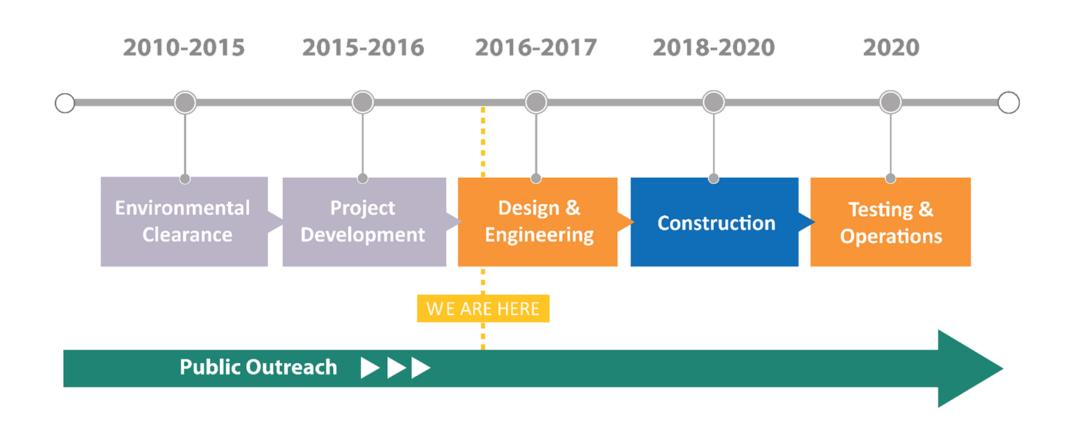


Safety Elements




Route Information / Signage

## Schedule & Next Steps



# Questions?








# **East Terminus at SARTC**

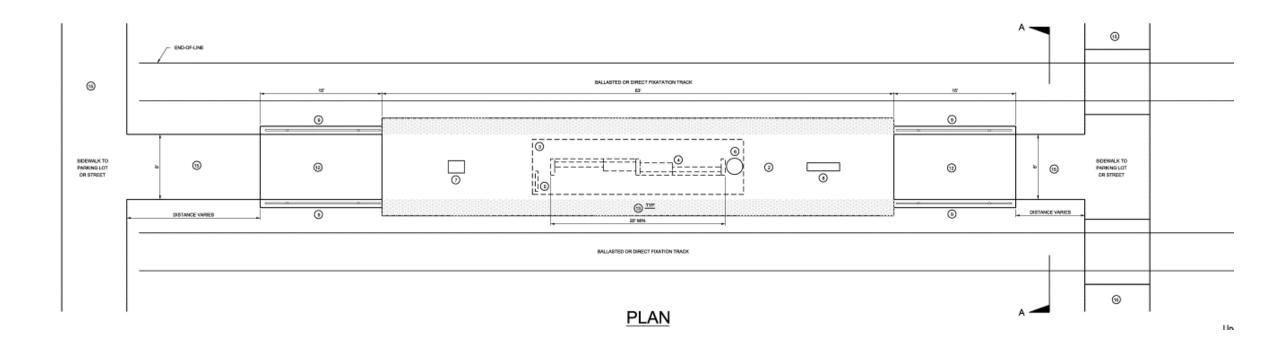


#### West Terminus at Harbor/Westminster

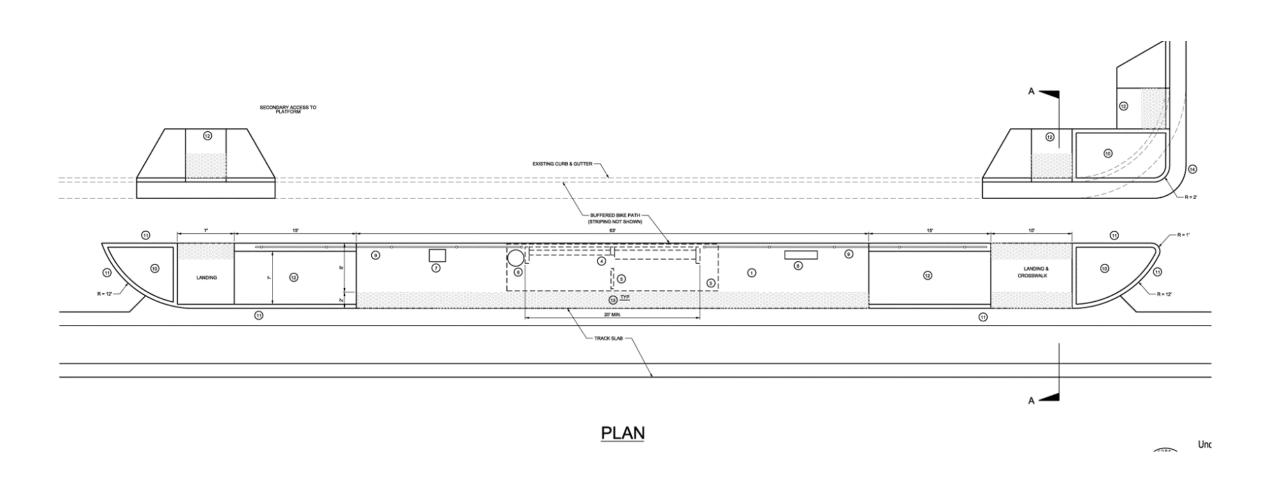




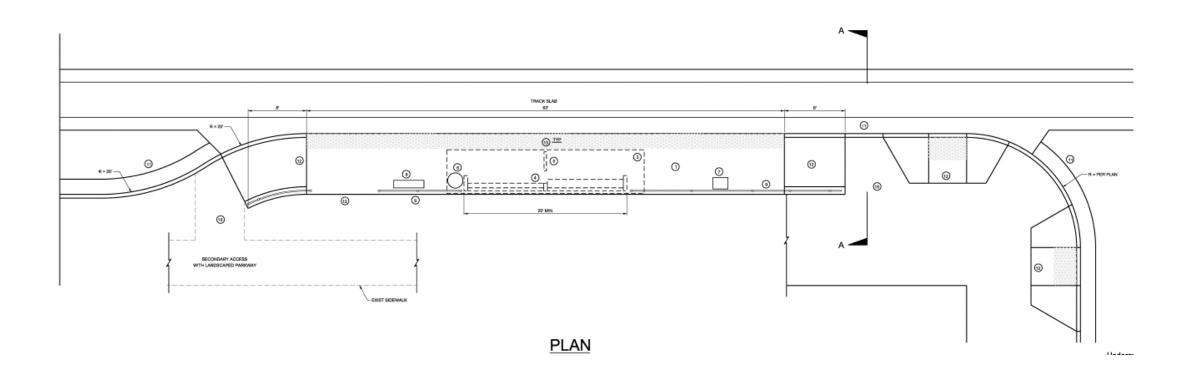
#### **Center Platform**



#### **Side Platform with Bike Lane**



# **Side Platform Sidewalk Extension**



#### Santa Ana Blvd from French to Ross



#### Santa Ana Blvd from Flower to Raitt

