OC Connect Garden Grove – Santa Ana





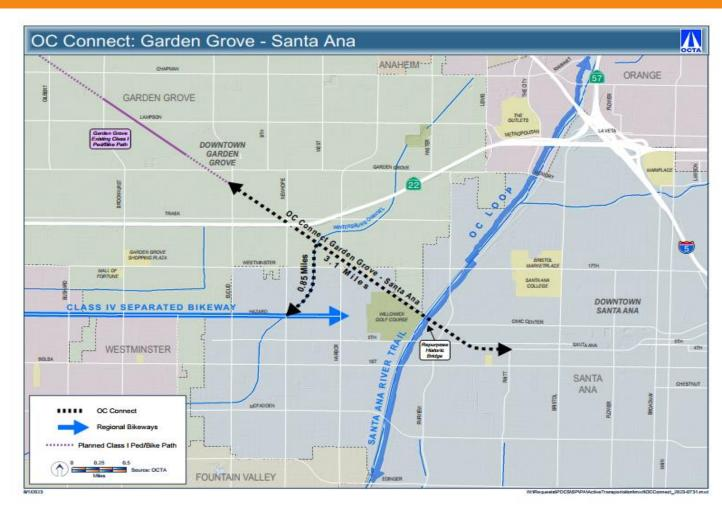
Corridor Overview

Project Location

Santa Ana, Garden Grove, County of Orange

Key Connections

- Santa Ana Blvd Bikeway
- Hazard Ave Cycle Track
- Santa Ana River Trail
- Downtown Garden Grove
- OC Streetcar
- Surrounding neighborhoods & stakeholders





Project scope and timeline

Key Elements

- Project management, baseline analysis, and agency coordination
- Engineering studies
- Preliminary design
- Environmental document
- Public Outreach

Key Dates


- July 2023: Project initiation
- August 2023: Site visit
- Oct/Nov 2023: Round 1 public outreach
- April/May 2024: Round 2 public outreach
- December 2024: OCTA Board Approval Recommendation



Project Overview

Key scope items

- Agency Coordination
- Engineering Studies
- Preliminary Design
 - 30 percent design
- Environmental Document
 - NEPA
 - CEQA





Community Outreach

- Diversity Outreach
- Stakeholder and CBO Engagement
- Pop-ups
- Canvassing/Mailers
- Multilingual Surveys
- Community Meetings/Webinars
- Digital Media














Keys to success

- Santa Ana River Trail interface
- Historic Bridge
- Environmental Site Assessment
- Roadway crossings
- Public buy-in and support





Questions/Comments?

