

Long-Range Transportation Plan Draft Preview

Citizens Advisory Committee October 18, 2022



Key Challenges

Growing travel demand and built-out roadway system

Evolving travel trends

Increasing climate-related risks

Changing funding outlook

Diversity, equity, and inclusion











Extend or Modify M2 Programs

Purpose:

 Invest funds in popular and effective programs beyond the sunset of M2

- Signal synchronization
- Roadway improvements
- Community circulators
- Metrolink service
- Transit accessibility
- Senior mobility
- Environmental mitigation







2. Expand Transit Services

Purpose:

• Provide more service tailored to local needs

How:

- Rapid bus (BRAVO!)
- Microtransit (OC Flex/SC Rides)
- High-capacity transit
- Reduced or free transit fares

SC Rides – City of San Clemente partnership with Lyft and Butterfli to provide subsidized on-demand rides to and from select areas throughout San Clemente.











3. Enhance Active Transportation

Purpose:

 Provide safe and attractive active transportation facilities through coordination with local jurisdictions

- Coordinate regional routes
- Support local routes
- Reallocation of excess roadway space





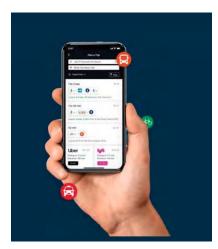
4. Explore Mobility Integration

Purpose:

• Improve access to mobility options and reduce first-/last-mile challenges

- Mobility hubs
- Mobility as a service
- Micromobility








5. Eliminate Freeway Chokepoints

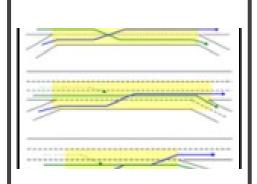


Purpose:

 Enhance safety and reduce driving delays within existing right-of-way

- Auxiliary lanes
- Braided ramps
- Address lane drops
- System management













6. Embrace Technology

Purpose:

 Leverage technology and services to provide more options and improve efficiency

- Electric vehicle charging stations
- Remote work/teleservices
- E-bikes/neighborhood electric vehicles
- Connected vehicles/enhanced signal synchronization
- Monitor emerging technology













Purpose:

 Preserve and protect transportation investments

- Maintain existing infrastructure
- Assess risks and mitigations
- Electric bus fleet





LRTP Goals Review

	Paths to Success							
Goals		Extend or Modify M2 Programs	Expand Transit Services	Enhance Active Transportation	Explore Mobility Integration	·	Embrace Technology	Elevate Maintenance and Resilience Priorities
Improve System Performance	Less time in traffic	Х				Х	X	
	Reliable travel times	Х	X		X	Х	X	
	Enhanced safety for all	Х				Х		
Expand System Choices	Improved access to jobs and key destinations	Х	X		X	Х	X	
	Improved access to transit		X		X			
	Fewer single-occupant vehicle trips	Х	X	X	X		X	
	Lower travel costs	Х	X	X	X			
	Expanded bikeways network			X				
	More multimodal and rideshare facilities				X			
Support Sustainability	Fewer vehicle miles traveled	Х	X	X	Х		X	
	Reduced emissions	Х	X	X	X	Х	X	X
	Maintains pavement conditions	Х						X
	Reduced climate-related risk							X

Short-Term Action Plan

Orange County Planning Activities					
Coordination with Local Partner Agencies	Transportation Demand Management				
Long-Term Transportation Funding Strategy	Mobility Hubs				
Corridor Studies and Improvements	Active Transportation Investments				
OC Transit Vision Update	Complete Streets				
Transit Support Services	Sustainable Transportation Strategies				
OC Metrolink Vision	Electric Vehicle Charging Infrastructure				
Managed Lane Studies	Joint Development Studies				
Future of the Toll Roads	Asset Management				
Freeway Chokepoints	Adaptation Planning				
Signal Synchronization Strategies	Traffic Model Update				

Short-Term Action Plan (continued)

Regional	DI	anning	Activities	
Negional	T U	anning	Activities	

Coordination with Regional Partner Agencies

Trade Corridors/Goods Movement

2024 RTP/SCS

2028 Olympics

LA Metro Countywide ExpressLanes Strategic Plan

San Diego's I-5 HOT Lane Project

West Santa Ana Branch/ Pacific Electric Right-of-Way

Gold Line Eastern Extension – Phase 2

Emerging Issues

Monitor Technology

Connected Infrastructure Needs Assessment

State and Federal Regulation

State and Federal Funding

Transportation Outreach and Education

Active Transportation Safety

Transit Use and Trip Planning

Diversity, Equity, and Inclusion

RTP/SCS – Regional Transportation Plan/ Sustainable Community Strategies LA Metro – Los Angeles Metropolitan Transportation Authority I-5 – Interstate 5 HOT – High-occupancy toll

Next Steps

October - November 2022

2024 RTP/SCS - Initial project list submittal

Complete draft LRTP document

Initiate public review period (45 days or more)



December 2022 – February 2023

Public engagement through mid-January

Review and respond to feedback

Prepare draft final LRTP



March 2023

Draft final LRTP to the OCTA Board of Directors

Public and Stakeholder Engagement

- Multilingual online survey, digital media, and print/radio ads
- Community events
- Multilingual printed materials
- Telephone helpline
- Telephone townhall
- OCTA Advisory Committees
- Community-based organizations



Poll Questions

How to Join



Select the top two elements that you believe would be most useful at mobility hubs. (select top two)

On-demand shuttle services (OC Flex)

Delivery/parcel lockers

Rideshare (Uber/Lyft)

Bike/e-bike share

E-scooter share

Carsharing (Zipcar, Getaround)

Please rank the following technologies in order of how much influence you think they might have (1 = most influence, 6 = least influence)

Electric vehicles

Remote Work / Teleservices

E-Bikes / Neighborhood Electric Vehicles

Connected / Autonomous vehicles

Vertiports / Air taxis

Other

Which of the Paths to Success do you think could provide the most benefit in Orange County? (select top three)

Extend/modify select M2 programs

Expand transit services

Enhance active transportation

Explore mobility integration

Eliminate freeway chokepoints

Embrace technology

Elevate maintenance and resilience priorities